


LANDSCAPE MANAGEMENT PLAN

23-43 & 45 Tattersall Road, Kings Park

11 SEPTEMBER 2019



CONTACT



WESTLEY OWERS NSW Environment Team Leader

T 02 8907 9096

E westley.owers@arcadis.com

Arcadis Level 16, 580 George Street Sydney NSW 2000

KINGS PARK METAL RECOVERY, PROCESSING AND RECYCLING FACILITY

Landscape Management Plan

Sell & Parker Pty Ltd

Francisco Medina, Sean

Author Fishwick

Checker Westley Owers

Approver Howard Richards

Report No 01

Date 11/09/2019

Revision Text E

This report has been prepared for Sell and Parker in accordance with the terms and conditions of appointment for Management Plan Updates dated 5th July 2019. Arcadis Australia Pacific Pty Limited (ABN 76 104 485 289) cannot accept any responsibility for any use of or reliance on the contents of this report by any third party.

REVISIONS

Rev. No	Rev. Date	Revision Description	Prepared by	Approved By	Signed
Α	February 2017	New document	МН	СМ	МН
В	July 2017	Revised Site Layout	МН	CM	МН
С	October 2017	Revised Site Layout – Fire Services	MH	СМ	MH
D	March 2018	Revised Site Layout	МН	СМ	МН
E	September 2019	Changes associated with MOD 3	FM, SF	HR	HR



CONTENTS

GLOSSARY	1
1 INTRODUCTION	3
1.1 Background	3
1.2 Purpose of this LMP	3
1.3 Site Location and Context	4
1.4 Site Description	
1.5 Existing Environment and Sensitive Receptors	
1.6 Scope	
1.7 Environmental Management System Context	
1.8 LMP Objectives and Outcomes	
•	
2 LEGAL AND CONSENT REQUIREMENTS	
2.1 Legislation	
2.3 Consent Conditions Compliance	
2.4 Licence	
2.5 Standards and Guidelines	
2.6 Consultation Process	13
2.6.1 Internal	14
2.6.2 External	14
2.6.3 Community	14
3 ROLES AND RESPONSIBILITIES	15
4 TRAINING	17
5 OPERATIONAL CRITERIA	18
5.1 Risk Assessment	18
5.2 Baseline Data and Relevant Limits	
5.3 Performance Measures	19
6 MITIGATION AND IMPLEMENTATION MEASURES	20
6.1 Landscape Measures	
6.2 Plant Species	
6.3 Maintenance	
6.4 Mitigation and Implementation Measures	
6.4.1 Protection	23
6.4.2 Erosion Control	23
6.4.3 Planting Plan	23

7 CONTROL MEASURES	24
7.1 Erosion and Sediment	24
8 MONITORING MEASURES	25
8.1 Yearly Survey	25
8.2 Monthly Inspections	25
9 CRITERIA EXCEEDANCE PROTOCOL	26
9.1 Corrective Actions	26
9.2 Incident Management	26
9.3 Emergency Management	27
9.4 Investigations	27
9.5 Managing and Reporting Non-Compliances with the LMP	27
10 COMPLAINTS HANDLING PROCEDURE	28
11 AUDITS	29
11.1 Internal	29
11.2 External	29
12 LMP REVIEW	30
13 REVIEW OF PLANS	31

APPENDICES

APPENDIX A AMENDED SITE LAYOUT

APPENDIX B ENVIRONMENTAL POLICY

APPENDIX C ORIGINAL APPROVAL

APPENDIX D MOD 1

APPENDIX E MOD 2

APPENDIX F MOD 3

APPENDIX G EPA LICENCE

APPENDIX H SITE IMAGE - LANDSCAPE ARCHITECTS LETTER

APPENDIX I SITE IMAGE - LANDSCAPE PLANS

APPENDIX J SITE IMAGE - LANDSCAPE DETAILS & MAINTENANCE SCHEDULE

APPENDIX K MONTHLY INSPECTION REPORT

APPENDIX L DPIE PLAN APPROVAL

GLOSSARY

Term	Definition
Arcadis	Arcadis Australia Pacific Pty Ltd
AQA	Air Quality Assessment
AQMP	Air Quality Management Plan
BCC	Blacktown City Council
BEMS	Blacktown Environment Management System
вом	Bureau of Meteorology
СЕМР	Construction Environmental Management Plan
СТМ	Construction Traffic Management
DA	Development Application
DPIE	Department of Planning, Industry and Environment (from 1 July 2019)
DP&E	(Former) Department of Planning and Environment
EIS	Environmental Impact Statement
ЕМР	Environmental Management Plan
EPA	Environmental Protection Authority
EPL	Environment Protection Licence
EP&A Act	Environmental Planning and Assessment Act 1979
ERM	Environmental Resources Management
The Facility	The Kings Park Metal Recovery, Processing and Recycling Facility
GEM	Group Environmental Manager
GHRM	Group Human Resources Manager
GSM	Group Safety Manager
НР	Higgins Planning
KPI	Key Performance Index
LMP	Landscape Management Plan
MOD	Modification
MOD 1	The approved modifications to The Original Approval dated 6 July 2017

Term	Definition
MOD 2	The approved modifications to The Original Approval and approved MOD 1 dated 26 February 2018
MOD 3	The approved modifications to The Original Approval and approved MOD 3 dated 29 May 2019
NMP	Noise Management Plan
NSW	New South Wales
OEMP	Operational Environmental Management Plan
The Original Approval	The approved Environmental Impact Assessment for SSD 5041 dated 12 November 2015
PIRMP	Pollution Incident Response Management Plan
POEO Act	Protection of the Environment Operations Act 1997
The Project	The approved activities under SSD 5041 and MODs 1 - 3
Sell & Parker	Sell and Parker Pty Ltd
Site Image	Site Image Landscape Architects
SSD	State Significant Development
The Site	The Sell & Parker Premises at 23-43 and 45 Tattersall Road, Kings Park NSW
WMP	Water Management Plan

1 INTRODUCTION

1.1 Background

This Landscape Management Plan (LMP) has been prepared by. Higgins Planning (HP) and updated by Arcadis Australia Pacific Pty Ltd (Arcadis) in collaboration with Sell and Parker Pty Ltd (Sell & Parker) for the Kings Park Metal Recovery, Processing and Recycling Facility (the Facility) at 23-43 and 45 Tattersall Road, Kings Park (the Site).

The Facility has been approved by the Department of Environment, Planning and Industry (DPIE) (formerly DP&E) under the State Significant Development (SSD) application No. 5041 dated 12 November 2015 (the Original Approval), including three associated modifications (the Project).

1.2 Purpose of this LMP

This LMP has been prepared on behalf of Sell & Parker in response to conditions A2 and B39 of the Project.

In particular, this LMP:

- Describes the landscape management of the Project including activities to be undertaken and relative timing
- Provides specific mitigation measures and controls that can be applied on-site to avoid or minimise negative environmental impacts
- Provides specific mechanisms for compliance with applicable policies, approvals, licences, permits, consultation agreements and legislation
- Describes the landscape management related roles and responsibilities of personnel
- States objectives and targets for issues which are important to the environmental performance of the Project
- Outlines a monitoring regime to check the adequacy of controls as they are implemented during construction.

The LMP details the landscaping measures Sell & Parker will implement to the site.

This LMP has been prepared to address the requirements of the Original Approval, based on information from:

- Environment Impact Statement prepared by Environmental Resources Management (ERM) dated July 2014;
- Landscape Plans and Report prepared by Site Image Landscape Architects (Site Image); and
- Landscape Management Plans prepared by Site Image.

This LMP has been completed with the assistance of Sell & Parker's consultation with the DPIE.

The structure of this LMP is based on the DPIE's (formerly Department of Infrastructure Planning and Natural Resources) "Guideline for the Preparation of Environmental Management Plans" (2004), as well as the requirements of the Environmental Impact Statement (EIS) and supporting documents. The plan also considers the requirements of DPIE's Environmental Management plan, Post Approval Guidelines (2018).

1.3 Site Location and Context

The Site is located in the mid-block of Tattersall Road, Kings Park and approximately 2.5 kilometres from the M7. This location is depicted in Figure 1. Kings Park is located within the Local Government Area (LGA) of Blacktown City Council (BCC), and is located approximately 41.2 kilometres from the Sydney Central Business District (CBD).



Figure 1 Site location

1.4 Site Description

The Site is located on the southern side of Tattersall Road, Kings Park (see Figure 1). The Site has a legal description of Lot 2 in DP 550522 and Lot 5 in DP 7086. The Site is significantly lower than the level of Tattersall Road to the north and is relatively flat/level with a fall towards its rear boundary. The Site is largely cleared, with the exception of some trees and screening plants scattered across the perimeter front and rear boundaries.

The existing Facility is screened by mature trees along the Tattersall Road frontage of the land between the property boundary and the existing acoustic wall along the frontage of the portion of the site at 45 Tattersall Road. An open storm water drainage channel, Waller Creek, runs along the eastern boundary. Adjacent to the Site's southern boundary is Breakfast Creek.

1.5 Existing Environment and Sensitive Receptors

The Facility is primarily surrounded by commercial and industrial land uses within a 500 metre radius. The exception to this is where residential land uses back on to Sunnyholt Road around 350 metres to the east of the site.

Being an industrial area, it is extensively cleared with the majority of vegetation being post development in origin. This includes local waterways that have been cleared by Council in realignment works.

The EIS prepared by Environmental Resource Management (ERM) accompanying the Original Approval, highlighted that the development was unlikely to have a negative impact on local species as the site was already cleared. The Facility would not impact the existing riparian zone and proposed tree removal would largely be the Casuarina (She oak) species planted in the previous development. The nearest sensitive receptor identified is that of a watercourse which is located along the rear or southern boundary of the Site, known as Breakfast Creek. Breakfast Creek This is a modified urban waterway that flows through the industrial estate from east to west the west to the east (refer to Figure 2 below).

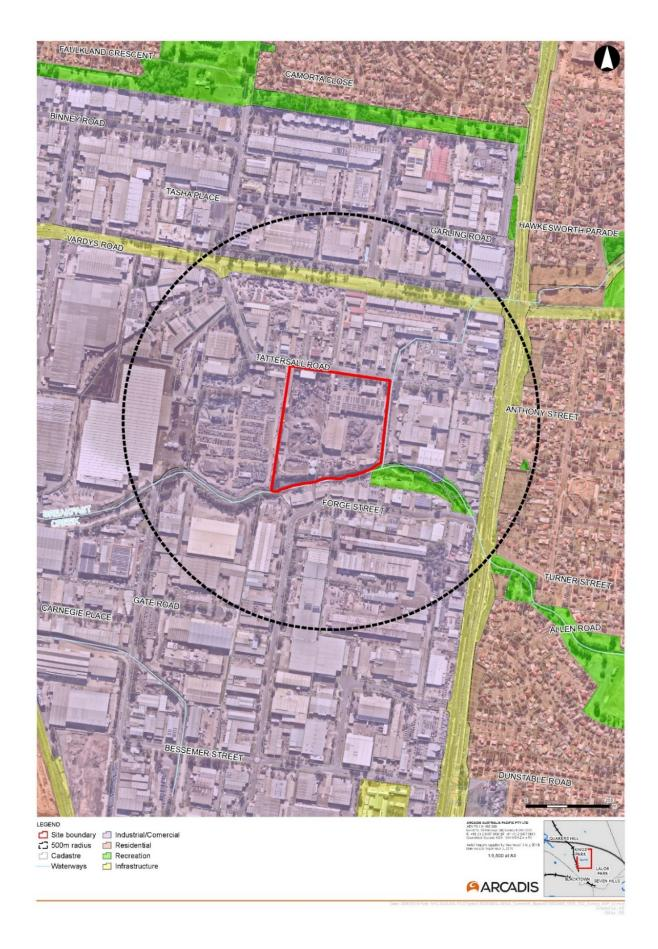


Figure 2 Nearby sensitive receptors

1.6 Scope

The scope of this LMP includes, but is not limited to:

- Describing the landscaping measures to be implemented
- Describing how landscaping will minimise the visual impact of the development
- Protecting the existing mature trees on the northern boundary of the site
- Monitoring and maintenance measures of revegetated areas.

1.7 Environmental Management System Context

Figure 3 below describes the structure of the Environment Management System (EMS) for the Facility and how it relates to this NMP.



Figure 3 Structure of the EMS for the Facility

The EMS establishes management responses and frameworks for each management plan and its implementation at the Facility. The EMS sets the evaluation criteria which will ensure systems and processes are continually reviewed for continuous improvement at the Site.

1.8 LMP Objectives and Outcomes

Table 1 below outlines the key objectives of this LMP.

Table 1: LMP Objectives and Outcomes

Objectives	Outcome	
To ensure compliance with all applicable regulatory conditions for the construction of the Facility.	Compliance is achieved, maintained and verified through independent auditing.	

Objectives	Outcome	
To minimise non-compliances.	Improved environmental protection.	
To implement agreed landscape management mitigation measures.	All agreed landscape management and mitigation measures are implemented and maintained.	

1.9 Environmental Policy

Sell & Parker are committed to operating to the principles of continuous improvement and reducing the sites environmental footprint. This is outlined in the Sell & Parker Environment Policy, a copy of which is included at **Appendix B** and available on the Sell & Parker website, www.sellparker.com.au under 'About us', 'links' and 'Environmental Reports'. All employees and contractors undergo an induction which includes familiarisation with the requirements of the Environment Policy.

Sell & Parker is committed to operating to the principles of continuous improvement and reducing the Site's environmental footprint. This is outlined in the Sell & Parker Environment Policy, a copy of which is included at **Appendix B** and available on the Sell & Parker website, www.sellparker.com.au under links and Environmental Reports. All employees and contractors undergo an induction which includes familiarisation with the requirements of the Environment Policy.

The key aspects of the Sell & Parker Environment Policy are:

- Ensure all employees, contractors and associates have an understanding of this Policy, the Environment Management System (EMS), Stormwater Management Plan and Safe Working Procedures
- Ensure all operations are undertaken in an environmentally responsible manner and in accordance with the relevant environmental legislation, regulations, statutory obligations and relevant voluntary codes of practice
- Measure, monitor and report on environmental initiatives
- Regularly review our business operations to identify and implement opportunities for improvement
- Record, investigate and implement the appropriate corrective action for all environment incidents
- Periodically review and revise this Policy and Safe Working Procedures to maintain their relevance.

Sell & Parker is committed to complying with all of its legal obligations. Compliance to applicable regulatory requirements in regard to the operations at the Facility will be achieved through:

- Identifying and assessing statutory requirements that are directly applicable
- Consulting with relevant government bodies and agencies
- Internally communicating relevant statutory requirements
- Providing relevant training
- Monitoring and reviewing internally and via third parties the Sell & Parker environmental management system
- Inspections by the Site, Group Safety and Group Environment Managers
- Updating EMP's where required should legislation change.

2 LEGAL AND CONSENT REQUIREMENTS

This section details the legislative requirements that relate to the site in terms of landscaping activities and management.

2.1 Legislation

Legislation relevant to construction management:

- Protection of the Environment Operations Act 1997
- Contaminated Land Management Act 1997.

2.2 Consent Conditions

Table 2below details Condition B39 for the LMP and where in this document they are addressed as required for approval of the Secretary.

Table 2: LMP Condition B39 summary and document reference

Section	SSD 5041 Landscape conditions	Document Reference		
	B39. Prior to the commencement of construction of the Development, the Applicant shall prepare a Landscape Management Plan to the satisfaction of the Secretary. The plan shall:			
B39 a)	be prepared by a suitably qualified and experienced person(s);	Sections 1.1 & 1.6		
B39 b)	detail the landscaping measures including vegetation that would be implemented to minimise the visual impact of the Development, particularly from adjoining premises and public vantage points;	Section 6 & Appendix H		
В39 с)	Describe the measures to be implemented to protect and retain the mature trees along the northern boundary of site: and	Section 6 & Appendix H		
B39 d)	include measures for monitoring and maintenance of vegetated areas.	Section 6, 8 & Appendix I		

2.3 Consent Conditions Compliance

The Original Approval (refer **Appendix C**) and Mods 1-3 (refer to **Appendices D, E & F**), provide details of all DPIE requirements for the Site's development. In **Table 3** below are the specific construction control, mitigation and monitoring requirements. The table has a document reference column indicating where the requirement is specifically addressed in the plan and/or other documentation.

Table 3: Development Consent Landscape Compliance Table

Section	SSD 5041 Landscape Conditions	Document Reference	
B39	Prior to the commencement of construction of the Development, the Applicant shall prepare a Landscape Management Plan to the satisfaction of the Secretary. The plan shall:		
В39 а)	be prepared by a suitably qualified and experienced person(s);	Sections 1.1 & 1.6	

Section	SSD 5041 Landscape Conditions	Document Reference
B39 b)	detail the landscaping measures including vegetation that would be implemented to minimise the visual impact of the Development, particularly from adjoining premises and public vantage points;	Section 6 & Appendix H
В39 с)	Describe the measures to be implemented to protect and retain the mature trees along the northern boundary of site: and	Section 6 & Appendix H
B39 d)	include measures for monitoring and maintenance of vegetated areas.	Section 6, 8 & Appendix I
B40	The Applicant shall carry out the Development in accordance with the Landscape Management Plan approved by the Secretary (as revised and approved by the Secretary from time to time), unless otherwise agreed by the Secretary;	This LMP
C5	Ensure that the environmental management plans are prepared in accordance with relevant guidelines.	Sections 1.6 & 2.5
C5 a)	Environment management plans have detailed baseline data.	Section 5.2
C5 b) i)	Environment management plans have a description of relevant statutory requirements.	Section 2
C5 b) ii)	Environment management plans (EMP's) include relevant limits or performance measures.	Section 5.2 & 5.3
C5 b) iii)	EMP's include specific performance indicators that are proposed to judge the performance of the development.	Section 5.3
C5 b) iv)	EMP's include the measures to be implemented to comply with statutory requirements, limits, performance measures or criteria.	Section 5.3
C5 c) i)	Monitoring program to report on the impacts and performance of the development.	Sections 8 & 11
C5 c) ii)	Monitoring program to report on the Sections 9.5 & 12 effectiveness of management measures.	
C5 c) iii)	Monitoring program for contingency to manage unpredicted impacts and their consequences.	Section 9.5
C5 c) iv)	A program to investigate and implement ways to improve environmental performance of the development over time.	Sections 1.9 & 12.0
C5 d) i)	A protocol for managing and reporting incidents.	Section 9.2
C5 d) ii)	A protocol for managing and reporting complaints.	Section 10
C5 d) iii)	A protocol for managing and reporting non- compliances with statutory requirements.	Section 9.5

Section	SSD 5041 Landscape Conditions	Document Reference
C5 d) iv)	A protocol for managing exceedance of the impact assessment criteria and/or performance criteria.	Section 9
C5 d) v)	A protocol for periodic review of the plan.	Section 12
C7	Incident reporting.	Section 9.2
C8	Provide regular reporting on the environmental performance of the development on its website, in accordance with the reporting requirements in any plans or programs approved in the consent.	Section 9.5
С9	Audits.	Section 11
C10	Within 3 months of commissioning the audit, submit a copy of the report to the secretary, together with responses to any recommendations contained in the audit report.	Section 11.2
C11	Annual review	Section 12
C12	Revision of plans	Section 13

2.4 Licence

The Sell & Parker Facility operates under an Environment Protection Licence (EPL) issued by the Environment Protection Authority (EPA). This EPL 11555 has been modified to reflect the Original Approval and the changed operational conditions as part of the Project.

EPL 11555 is available on the EPA website and the Sell & Parker website, www.sellparker.com.au, under links and Environmental Reports. The licence is attached in Appendix G.

2.5 Standards and Guidelines

The main standards, policies and guidelines relevant for the development and operation of the Site include:

- Managing Urban Stormwater Soils and Construction Vol. 1 (Landcom, 2004)
- Guideline for the Preparation of Environmental Management Plans: Department of Infrastructure Planning and Natural Resources, 2004
- Environmental Management Plans Post Approval Guidelines, Department of Planning and Environment, 2018.

2.6 Consultation Process

Sell & Parker is committed to meaningful stakeholder engagement and has worked in collaboration with relevant government agencies and local community to work through issues associated with site approvals and operations.

2.6.1 Internal

Discussions with directors, senior managers, key personnel and contractors have been conducted in the development of this LMP.

2.6.2 External

The following authorities have been consulted with in relation to requirements of this AQMP;

- Department of Planning, Industry and Environment (DPIE) (formerly DP&E)
- Environment Protection Authority (EPA)
- Blacktown City Council (BCC).

No issues have been raised by other government authorities.

2.6.3 Community

Feedback from the community was sought during the development application process for the Original Approval. This feedback was considered in the development of this LMP.

The process by which the community was consulted included:

- · Community consultation meeting
- Mailbox drop.

Community feedback was made available on the DPIE's website.

Prior to the commencement of construction and during the construction process, letter box drops and informal meetings occurred with the closest neighbouring businesses along Tattersall Road.

3 ROLES AND RESPONSIBILITIES

The key positions and their environmental duties around environmental management are outlined in **Table 4** below.

Table 4: Landscape Management Roles and Responsibilities

Company	Role	Responsibility
Sell & Parker	Directors	 Ensure resources and funding is available to perform required tasks Ensure managers have required skills and training to fulfil required tasks Ensure managers are fulfilling required monitoring and reporting tasks.
Sell & Parker	Site Manager	 Ensure all site personnel have and maintain recommended training Ensure any non-conformances are investigated and where required reported Utilise CCTV to ensure process efficiencies are being maintained.
Sell & Parker	Legal	 Ensure legislative updates are passed though and documents and licences are appropriately updated.
Sell & Parker	Site Supervisors	Report any known or suspected issues.
Sell & Parker	Group Safety Manger	 Overall Site Safety Approve any safety matters that impact site operations Ensure there are site specific Safety Plans and Safe Work Method Statements Ensure compliance with Sell & Parker Contractor Management Systems.
Sell & Parker	Group Environmental Manager	 Overall site environmental activities; Liaise with relevant authorities as required Ongoing development of EMP's and revision where required Review monitoring reports for compliance Brief contractors of environmental requirements for their activities Inspect works and when required do sampling Ensure monitoring is taking place Ensure reporting is taking place

Company	Role	Responsibility
		Where applicable, community consultation is fulfilled.
Sell & Parker	All Personnel	Report any known or suspected issues
		 Be aware of and where applicable, minimise the impact of their activities on the landscaped areas.
Contractor	Site Manager	Fulfilment of applicable Sell & Parker EMP requirements
		 Reporting of any known or suspected issues
		 Be aware of and where applicable, minimise resource usage in their activities
		Follow all reasonable directions.

4 TRAINING

All on site employees and contractors will undergo site induction and training which is a combination of Sell and Parkers Learning Management System (LMS), regular toolbox talks/chats, and other on the job training. This will include relevant landscape management training. Training will vary depending on specific duties performed but will include:

- Landscape plan measures
- Consent requirements
- · Licence requirements
- Monitoring processes
- Mitigation measures
- · Complaint process.

Training programs are designed by the Group Human Resources Manager (GHRM), Group Safety Manager (GSM) and the Group Environment Manager (GEM) and Legal. The Site Manager is responsible for ensuring training is undertaken, as outlined in Section 4 of this LMP.

5 OPERATIONAL CRITERIA

There are no specific operational criteria in the Original Approval related to landscape management.

5.1 Risk Assessment

The following is an overview of the potential environmental impacts on landscape due to site operations and construction activities.

Table 5: Runoff Risk Assessment

Issue	Potential Impacts	Comment	Risk Ranking
	Runoff into landscaped areas	Landscaped areas are in general in higher elevations than operational areas of site or behind guttering. Where runoff may impact landscaped areas diversion devices are to be put into place.	Low
	Runoff from landscaped areas	Sediment screens to be utilised until landscaping is established.	Low
Runoff		Newly landscaped areas to undergo additional visual monitoring, particularly after rain events.	
		Any issues are to be rectified immediately.	
	Construction works	Diversion devices in place.	Medium
		Material stockpiles have sediment controls. Works regularly inspected.	

Specific erosion and sediment mitigation measures and controls have been assessed in the Stormwater Management Plan prepared by ERM dated September 2015, and the Soil and Water Management Plan prepared by ERM dated May 2016.

General assessment for plantings is as follows:

Table 6: Landscape Risk Assessment

Issue	Potential Impacts	Comment	Risk Ranking
Low survival rate	Non-conformance against plan	Regular inspections. Regular watering. Replanting. Investigation if issue persists.	Medium
Unexpected finds	Heritage or contamination issue	Have an unexpected finds procedure in place.	Low
	Disturbance of contaminated soils.	Investigate excavation works that expose underlying soils for potential contamination.	Low
Invasive species	Weed infestation	Regular inspections.	Low



5.2 Baseline Data and Relevant Limits

There are no baseline data and relevant limits in the Original Approval that relate to landscaping.

5.3 Performance Measures

The performance measure for the LMP will be that the landscaping is carried out in accordance with the Site Image Landscape Plans in Appendix I and maintained in accordance with the Maintenance Schedule in Appendix J.

6 MITIGATION AND IMPLEMENTATION MEASURES

The main issues for the LMP are:

- The implementation in accordance with the Project
- · The ongoing maintenance
- Mitigation measures.

6.1 Landscape Measures

The landscape measures (including vegetation) that would be implemented to minimise the visual impact of the Facility, particularly from the adjoining premises and public vantage points, are included in the Landscape Architect Report by Site Image provided at Appendix H.

The relevant sections from the Site Image Landscape Architect Report are included below:

Northern Boundary

45 Tattersall Road

On 45 Tattersall Road, the northern boundary consists of existing vegetation of trees and shrubs. This vegetation will remain, and any gaps will be infilled with eucalypts.

The vegetation on 45 Tattersall Road is separated from the business operations by the acoustic wall and dust screen which protected these mature trees during construction.

The existing northern acoustic fence and dust screen assist in minimising the visual impact of the Facility on the public domain along Tattersall Road.

Previous works on the northern boundary had minimal impacts and included:

- Removal of privet;
- Infill trees with Eucalypt Species
- · General weeding.

23-43 Tattersall Road

The northern boundary of 23-43 Tattersall Road consists of a number of mature trees and turf. These mature trees along this boundary are well established and are well separated by fencing and buildings from the operational nature of the business. This clear separation has provided protection to these trees during previous construction works and ongoing site operations.

Towards the western boundary of 23-43 Tattersall Road, some trees were removed to enable the installation and operation of noise, dust monitoring equipment and fire services infrastructure. These trees have been replaced in other areas along this boundary.

Previous works on the northern boundary had minimal impacts and included:

- Removal of a few trees for the installation of noise, fire and dust monitoring equipment
- General weeding
- Proposed additional trees.

Northern boundary protection measures for existing mature trees

The measures to be implemented to protect and retain the mature trees along the northern boundary of the site are:

- There are no proposed building works along the front of this part of the northern boundary and the required fire services infrastructure on the northern boundary is minimal
- The landscaping works along the northern boundary included
 - Removal and replacement of privet trees
 - Removal of trees required for the installation of the noise and dust monitoring equipment and fire services
 - Additional trees proposed to infill gaps
- · Replacement of existing dust screens.

Western Boundary

MOD 2included the relocation of an acoustic fence on the western boundary. This resulted in the removal of trees along the western boundary. This fence is 10m high and was constructed from colorbond which considerably reduces the visual impact of the Facility The western boundary also includes infill planting of Casuarina trees to provide additional screening to the Site.

Southern Boundary

To the southern boundary of 45 Tattersall Road, Breakfast Creek runs in the form of a sandstone culvert planted with aquatic species. Between the creek and the Facility is a thick screen of bamboo. The bamboo provides significant screening from neighbouring properties to the south.

Following along the southern boundary to 23 Tattersall Road, existing mature species and shrubs to the boundary have been retained inside the colorbond and electric fences.

Council have planted Eucalyptus trees along Breakfast Creek (southern boundary) as part of the creek's maintenance works. These also provide visual screening to the southern boundary.

Eastern Boundary

An electrical easement along this boundary limits further planting and species. Planting of large trees will impact the access to the electrical substation and are not allowed. The eastern boundary is screened by bamboo and the acoustic barrier along this edge.

6.2 Plant Species

The Site Image Plant Schedule at **Appendix J** includes the below appropriate species for planting on the site.

Vegetation Type	Species	Attributes
Trees	Angophora floribunda	Nectar a source of food for many species including numerous invertebrates, flying foxes and seed eating parrots. Foliage foraged upon by insectivorous birds.

Vegetation Type	Species	Attributes
		Screening tree with a good canopy. May develop hollow logs with age which are utilised by a wide range of fauna.
	<u>Allocasuarina</u> <u>verticillata</u>	Nitrogen fixer. Flowers during winter. Cylindrical woody cones which fruit all year round contain winged seeds which are an important food source for parrots. Foliage foraged upon by insectivorous birds.
	Casuarina cunninghamiana	Very fast growing and long-lived. Good as a wind break. Improves soil fertility by fixing nitrogen. Parrots and finches eat seed, wrens and other birds nest in foliage.
	Eucalyptus leucoxylon	A pretty open formed tree with pink flowers from June to January. Planted for windbreaks, screening and shade. Good for honey production. Very attractive to birds.
Shrubs	Acacia decurrens	Nitrogen fixer. Bird and bee attracting, flowering between July and early September.
		Produces seeds that are available between November and January.
	Acacia falcata	Nitrogen fixer. Bird and bee attracting, flowering in early winter.
		Produces seeds that are available in the spring. Popular with butterflies and caterpillars.
	Bursaria spinosa var macrophylla	Popular with insects including butterflies and caterpillars. Flowers around Christmas.
		Provides an intricate architecture of thorns and twiggy foliage much sought after by numerous species of spiders for constructing their webs.
	Calistemon citrinus	Generally flowers in late spring but in good conditions can flower twice per year.
		Bird and insect attracting.
	Rhagodia parabolica	Main season for flowering and fruiting is spring to summer.
		A valuable food and habitat source for wildlife especially insects that feed on the small flowers.
	Westringia fruiticosa	Can flower throughout most of the year but mainly spring to summer. Small mauve flowers are insect attracting.
Ground covers	Correa 'Dusky Bells'	Bird and insect attracting. Cover for ground dwelling species such as small lizards. Flowers from winter to early spring.
	Dianella longifolia	Hardly plant which flowers from late spring through to summer. Insect attracting

Vegetation Type	Species	Attributes
	Lomandra longifolia	Flowers are heavily scented and dioecious. The heavy-smelling nectar on flowers attracts not only standard insects but also pollinating beetles. Fruits in summer with mature seeds shed quickly. Of high wildlife value as a shelter for ground fauna.
	Myoporum parvifolium	The flowers occur in the leaf axils in late spring through to early autumn. Flowers may be white or pale pink with purple spots. The flowers are followed by globular shaped fruits. Of high wildlife value as a shelter for ground fauna.

6.3 Maintenance

The Site Image Maintenance Schedule is included in Appendix J. Maintenance works will be carried out as required and may be outside of operational hours.

6.4 Mitigation and Implementation Measures

The main issues for landscape management that have been identified for site are:

- Protection
- Maintenance
- Erosion control.

Measures that will be implemented to ensure all reasonable and feasible mitigations are employed to minimise these issues include:

6.4.1 Protection

The landscaping areas are outside of and in general elevated or guarded by guttering from operational zones which provides protection from issues.

Guarding is utilised in some areas to protect plantings from unexpected ingress. Damaged plants are to be replaced.

The GEM does monthly inspections to ensure plantings are protected and where required organise plants to be replaced.

6.4.2 Erosion Control

Diversion devices, sediment screens, matting, furrows, logs and/or other required items are to be utilised to ensure landscaped areas do not become damaged from sediment transportation. The same devices also assist in ensuring that materials do not leave the landscaped areas and cause issues elsewhere.

6.4.3 Planting Plan

The planting plan will be carried out in accordance with the Landscape Plans in Appendix I to minimise the visual impact of the Facility.

7 CONTROL MEASURES

The landscape management control measures for site shall include, but will not be limited to:

7.1 Erosion and Sediment

Material handling will meet the requirements of *Managing Urban Stormwater – Soils and Construction Vol. 1 (Landcom, 2004)*.

8 MONITORING MEASURES

The landscape management monitoring measures for site include:

8.1 Yearly Survey

The plantings undergo annual surveys to validate survival rates and the quality of the establishment.

8.2 Monthly Inspections

Each month there is a formal site inspection conducted by the GEM. The inspections, amongst other objectives, are designed to ensure:

- All reasonable and feasible measures are employed to protect landscaped areas;
- · Maintenance of landscaped areas is being undertaken;
- · Erosion control devices, where employed, are effective; and
- · Key tree plantings are surviving.

Results of the inspections are recorded and kept on file. The Monthly Inspection Checklist is included in Appendix K.

9 CRITERIA EXCEEDANCE PROTOCOL

The GEM is responsible for criteria exceedance protocol checks.

Should there be a confirmed occurrence of an exceedance of operational criteria, then the below corrective actions are initiated.

There are no landscape management exceedance related criteria in the Original Approval. The below section details the corrective actions required for environmental issues.

9.1 Corrective Actions

When monitoring indicates that there is a confirmed occurrence of an exceedance, corrective actions shall be instigated. Environmental corrective actions shall be the responsibility of GEM; it is their task to ensure:

- That the source/s of the exceedance are determined;
- That the issue is promptly addressed;
- Contingency measures, if required, shall be determined and put in place, such as;
 - Area isolation;
 - Sediment screens;
 - Water diversions; or
 - Additional planting;
- Directors are notified;
- If required, relevant regulating authorities will be notified;
- The issue will be detailed and its rectification documented for reporting purposes;
- An investigation report is completed; and
- An improvement process is implemented to ensure, where possible, the incident is not repeated.

The GEM is responsible for:

- Logging the issue so it will be discussed in the yearly review;
- Reviewing the relevant sections of the BEMS, to determine what improvements, if any, can be implemented; and
- Reviewing the relevant sections of the Blacktown Environment Management System (BEMS), to determine what improvements, if any, can be implemented.

9.2 Incident Management

All incidents and near misses are documented and recorded by the Group Safety Manager (GSM). All issues with an environmental aspect are recorded by the GEM in the environmental incident and near miss register. This data is presented during the yearly review. Negative trends will be investigated and root causes determined. Changes will be made to reduce determined root causes of incidents.

If an event or activity occurs that has, is likely to, or could potentially cause harm to the environment, whether that harm is on or off the premise, the emergency management procedure will be enacted as set out in Section 9.3 below.

9.3 Emergency Management

Environmental emergencies will enact the Pollution Incident Response Management Plan (PIRMP). The PIRMP has been updated to reflect the expansion of the Facility. It is available on the Sell & Parker web site, www.sellparker.com.au under links and Environmental Reports. If the PIRMP is enacted then the EPA and DPIE will be informed as will other regulatory authorities as outlined in the plan.

9.4 Investigations

Environmental incidents and high potential near misses will be scrutinised by the GEM to determine if an investigation is warranted. All proven exceedances will be investigated. When a formal environmental investigation is to be conducted, the GEM will be the lead investigator. Investigations shall be conducted as per the established procedure.

9.5 Managing and Reporting Non-Compliances with the LMP

Once the LMP has been approved and implemented on the Site, the GEM will carry out monthly landscape inspections to ensure the maintenance of the landscaping areas. Should the approved landscape areas not meet the approved landscape plans (Appendix I) or the maintenance schedule (Appendix J), the GEM will have the Site Manager organise plant replacement, mulching, erosion control, weed and rubbish removal, pruning, spraying, fertilising, watering or lawn maintenance, as required.

Reporting on the Landscape Plan will be completed on a monthly basis via an Inspection Report (Appendix K) by the GEM and the results will form part of the monitoring and reporting processes required under Condition C14 of the Original Approval.

10 COMPLAINTS HANDLING PROCEDURE

Complaints are handled as outlined in the complaints handling procedure, are documented on the complaints handling form and recorded on the complaints handling register. The complaints register is available on the Sell & Parker website, www.sellparker.com.au.

Sell & Parker have a complaints phone number (02 8212 9561) as advertised next to the exit gate at 45 Tattersall Road. Complaints can also be registered through the Sell & Parker website www.sellparker.com.au, or by calling the Facility at 23-45 Tattersall Road, Kings Park on (02) 9621 2633.

11 AUDITS

11.1 Internal

Sell & Parker will conduct topic specific audits to validate that its systems are tracking and controlling environmental aspects that have a potential to cause non-conformances against its regulatory responsibilities. The GEM shall be responsible for audits.

11.2 External

Sell & Parker as per Condition C9 in the Original Approval, will conduct independent audits, conducted by a suitably qualified auditor, to assess the progress of the development against its consent conditions for the life of the consent. The auditor shall:

- be approved by the Secretary as per condition C9 (a) of the Original Approval
- meet Condition C9 (b) of the consent
- audit against Conditions C9 (c), (d), (e) and (f) of the Original Approval.

The results of the audit will be presented to the Sell & Parker board and be available on the Sell & Parker website.

Within three (3) months of commissioning the audit, a copy of the report with Sell & Parker responses to any recommendations made will be provided to the Secretary.

12 LMP REVIEW

As per condition C12 of the Original Approval, a review of relevant sections of the BEMS will be instigated:

- · when conducting an annual review
- · after an incident that results in regulator notification
- when conducting an external third party audit
- when modifying the consent.

A yearly review of the development including the environmental performance of the operations shall be presented at a Board Meeting. Issues to be discussed in the meeting include, but are not limited to, the items listed in Condition C11 of the Original Approval.

As part of Sell & Parkers continuous improvement commitment, to ensure compliance now and in the future, the CEMP will be revised as required to incorporate measures, protocols or procedures to improve the environmental performance of the Facility.

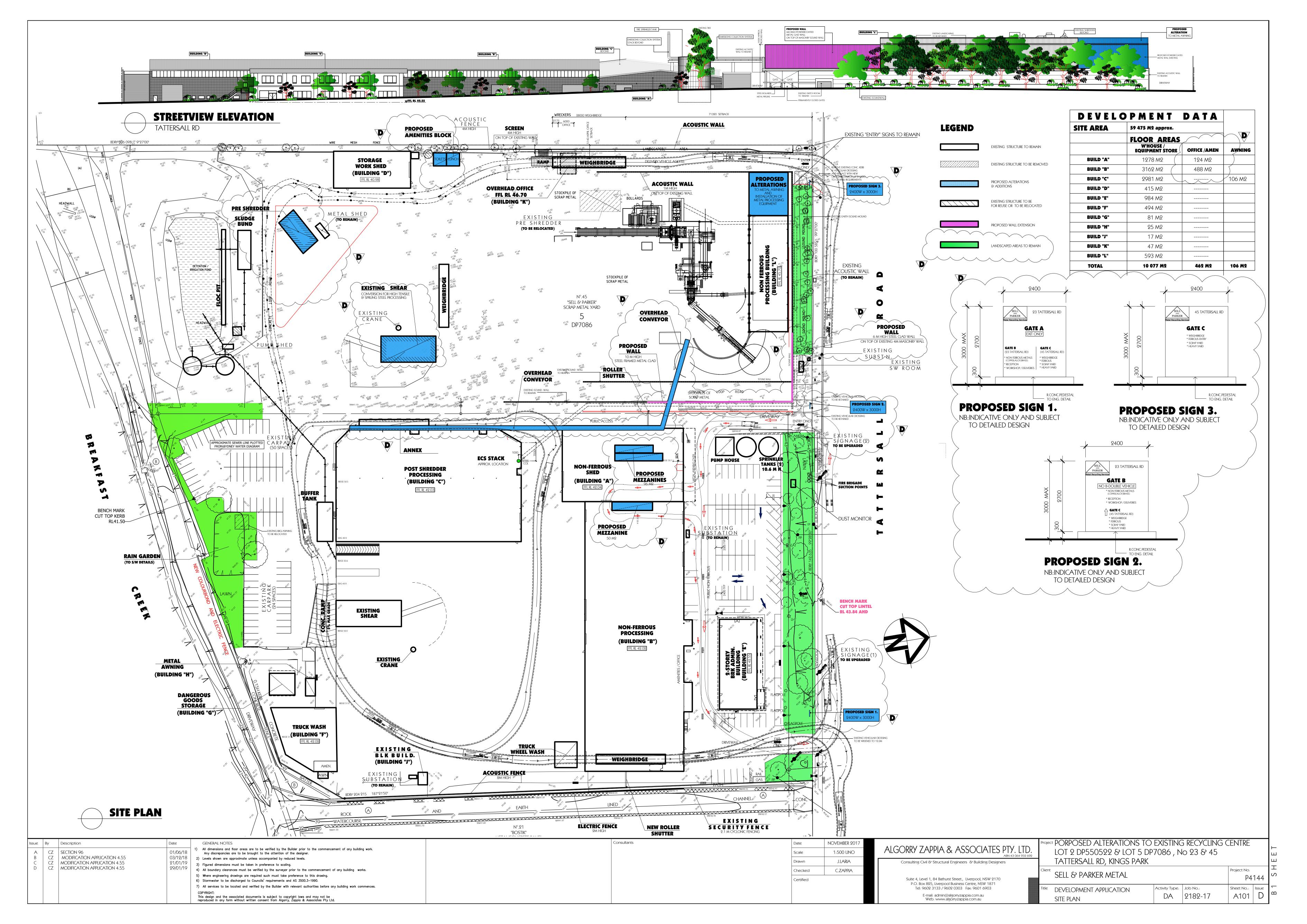
13 REVIEW OF PLANS

As per Condition C13 of the Original Approval, the operation of the Facility will be "undertaken in accordance with all relevant updated and/or amended strategies, management plans and programs approved by the Secretary (or as revised and approved by the Secretary), unless otherwise agreed by the Secretary".

Should a modification to the Original Approval be approved, the relevant management plan/s will be updated and sent to the Secretary for approval.

Rev. No	Rev. Date	Revision Description	Prepared by	Approved By	Signed
Α	February 2017	New document	МН	СМ	МН
В	July 2017	Revised Site Layout	МН	CM	МН
С	October 2017	Revised Site Layout – Fire Services	MH	СМ	MH
D	March 2018	Revised Site Layout	МН	CM	МН
E	September 2019	Changes associated with MOD 3	FM, SF	HR	HR

APPENDIX A AMENDED SITE LAYOUT



APPENDIX B ENVIRONMENTAL POLICY



ENVIRONMENTAL POLICY

This Policy applies to all Sell and Parker and associates entities (Sell and Parker) employees, contractors and visitors.

Sell and Parker are committed to achieving a clean and healthy environment by providing services, conducting operations and recycling material that will not cause harm to the environment.

Sell and Parker are committed to minimizing our environmental footprint in the course of our business operations.

Sell and Parker are committed to developing, implementing and maintaining an Environmental Management System (EMS) that complies with the requirements of international standard ISO 14001.

We will meet these commitments through the following objectives:

- Ensure all employees, contractors and associates have an understanding of this Policy, the EMS, Storm water Management Plan and Safe Working Procedures.
- Ensure all operations are undertaken in an environmentally responsible manner and in accordance
 with the relevant environmental legislation, regulations, statutory obligations and relevant voluntary
 codes of practice.
- Measure, monitor and report on environmental initiatives.
- Regularly review our business operations to identify and implement opportunities for improvement.
- Record, investigate and implement the appropriate corrective action for all environment incidents.
- Periodically review and revise this Policy and Safe Working Procedures to maintain their relevance.

Sell and Parker reserves the right to remove from the work site anyone who breaches these conditions. For employees any breach of this Policy will be considered serious and may result in disciplinary action, up to and including termination of employment, legal action could be taken against them and they could be exposing Sell and Parker to liability.

All Sell and Parker Managers are held accountable for ensuring this Policy is effectively implemented.

Responsibility for the application of this Policy lies with all Sell and Parker employees, contractors and visitors undertaking activities on behalf of Sell and Parker and within Sell and Parker control.

Luke ParkerMorgan ParkerDirectorDirectorSell and Parker Pty LtdSell and Parker Pty Ltd

 Doc #:
 PM-P01
 Version:
 1.0
 Date:
 06/2014
 Review Date:
 06/2015

APPENDIX C ORIGINAL APPROVAL

Development Consent

Section 89E of the Environmental Planning and Assessment Act 1979

I grant consent to the development application referred to in Schedule 1, subject to the conditions in Schedule 2.

These conditions are required to:

- prevent, minimise, and/or offset adverse environmental impacts including economic and social impacts:
- set standards and performance measures for acceptable environmental performance;
- require regular monitoring and reporting; and
- provide for the ongoing environmental management of the development.

Daniel Geary

A/Executive Director

Key Sites and Industry Assessments

Sydney

2th NOVEMBER

2015

SCHEDULE 1

Application No.:

SSD 5041

Applicant:

Sell and Parker Pty Ltd

Consent Authority:

Minister for Planning

Land:

23-43 and 45 Tattersall Road, Kings Park (Lot 2 DP 550522

and Lot 5 DP 7086)

Development:

Increasing the processing capacity of the existing metal recycling facility, including reconfiguration and expansion of the facility into the adjoining site at 23-43 Tattersall Road,

Kings Park.

TABLE OF CONTENTS

DEFINITIO	NS	III
SCHEDUL	E 2	1
PART A	ADMINISTRATIVE CONDITIONS	1
	GATION TO MINIMISE HARM TO THE ENVIRONMENT	1
	MS OF CONSENT	1
_	TUTORY REQUIREMENTS	1
	DING CODE OF AUSTRALIA	1
	TS OF CONSENT OLITION	1
	OLITION RENDER OF CONSENT	2 2
	GED SUBMISSION OF PLANS OR PROGRAMS	2
	RATION OF PLANT AND EQUIPMENT	3
	EOROLOGICAL MONITORING	3
	TECTION OF PUBLIC INFRASTRUCTURE	3
	PUTE RESOLUTION	3
PART B	ENVIRONMENTAL PERFORMANCE	4
WAS	TE MANAGEMENT	4
	AND WATER	4
	QUALITY	6
	LOSION LIMITS	7
	SE AND VIBRATION FFIC AND ACCESS	7
	ARD AND RISK	8 9
	IAL AMENITY	9
	ITAGE	9
	URITY	10
PART C	ENVIRONMENTAL MANAGEMENT, REPORTING AND AUDITING	11
ENV	IRONMENTAL MANAGEMENT	11
REP	ORTING	12
	PENDENT ENVIRONMENTAL AUDIT	12
ACC	ESS TO INFORMATION	13
	A – SITE AND LAYOUT PLANS	14
APPENDIX	B – MANAGEMENT AND MITIGATION MEASURES	20

DEFINITIONS

Act Environmental Planning and Assessment Act 1979

Applicant Sell and Parker Pty Ltd, or anyone else entitled to act on this consent

Construction The demolition of buildings or works, the carrying out of works, including bulk

earthworks, and erection of buildings and other infrastructure covered by this

consent

Council Blacktown City Council

Day The period from 7 am to 6 pm on Monday to Saturday

Department Department of Planning and Environment

Development The development that is approved by this development consent and as

generally described in Schedule 1

EIS Environmental Impact Statement prepared by ERM dated July 2014

ENM Excavated Natural Material

EPA Environment Protection Authority

EPL Environment Protection Licence under the Protection of the Environment

Operations Act 1997

Evening The period from 6 pm to 10 pm

Feasible Feasible relates to engineering considerations and what is practical to build

Heavy vehicle Any vehicle with a gross vehicle mass of 5 tonnes or more

Heritage Item An item as defined under the Heritage Act 1977, and assessed as being of

local, State and/ or National heritage significance, and/or an Aboriginal Object or Aboriginal Place as defined under the *National Parks and Wildlife Act 1974*.

Incident A set of circumstances that:

• causes or threatens to cause material harm to the environment; and/or

breaches or exceeds the limits or performance measures/criteria in this

consent

Material harm to the

environment

Actual or potential harm to the health or safety of human beings or to ecosystems that is not trivial

Mitigation Activities associated with reducing the impacts of the development prior to or

during those impacts occurring

Morning shoulder The period from 6 am to 7 am on Monday to Saturday

OEH Office of Environment and Heritage
Operation The receipt or processing of waste

POEO Act Protection of the Environment Operations Act 1997

Reasonable Reasonable relates to the application of judgement in arriving at a decision,

taking into account: mitigation benefits, cost of mitigation versus benefits

provided, community views and the nature and extent of potential

improvements

Regulation Environmental Planning and Assessment Regulation 2000

Secretary Secretary of the Department, or nominee

Site Land referred to in Schedule 1

VENM Virgin Excavated Natural Material

SCHEDULE 2

PART A ADMINISTRATIVE CONDITIONS

OBLIGATION TO MINIMISE HARM TO THE ENVIRONMENT

A1. The Applicant shall implement all reasonable and feasible measures to prevent and/or minimise any harm to the environment that may result from the construction, operation or decommissioning of the Development.

TERMS OF CONSENT

- A2. The Applicant shall carry out the Development in accordance with the:
 - a) EIS prepared by ERM dated July 2014;
 - b) Response to Submissions report prepared by ERM dated 7 January 2015;
 - c) Supplementary Response to Submissions prepared by Mecone dated 30 June 2015;
 - d) Supplementary Response to Submissions prepared by Sell and Parker Pty Ltd dated 3 September 2015;
 - e) Site layout plans and drawings (See Appendix A); and
 - f) Management and Mitigation Measures (see Appendix B).
- A3. If there is any inconsistency between the above documents, the most recent document shall prevail to the extent of the inconsistency. However, the conditions of this consent shall prevail to the extent of any inconsistency.
- A4. The Applicant shall comply with any reasonable requirement/s of the Secretary arising from the Department's assessment of:
 - a) any reports, plans, strategies, programs or correspondence that are submitted in accordance with this consent; and
 - b) the implementation of any actions or measures contained in these reports, plans, strategies, programs or correspondence.

STATUTORY REQUIREMENTS

A5. The Applicant shall ensure that all licences, permits, and approvals/consents are obtained as required by law and maintained as required throughout the life of the Development. No condition of this consent removes the obligation for the Applicant to obtain, renew or comply with such licences, permits or approvals/consents.

BUILDING CODE OF AUSTRALIA

A6. The Applicant shall ensure that all new buildings and structures, and any alterations or additions to existing buildings and structures are constructed in accordance with the relevant requirements of the *Building Code of Australia*.

LIMITS OF CONSENT

Waste limits

- A7. The Applicant shall not receive or process on the site more than 350,000 tonnes per calendar year of waste, subject to Condition A8.
- A8. Despite Condition A7, the Applicant shall not receive or process on the site more than 90,000 tonnes per calendar year of waste (on a weekly pro-rata basis) until:
 - a) the Emissions Collection System for the hammer mill has been commissioned in accordance with Condition B20 and approved by the Secretary for operation; and
 - b) a Final Occupation Certificate has been issued for the Development.

- A9. In deciding whether to grant approval to operate the Emissions Collection System for the hammer mill in accordance with Condition A8, the Secretary shall take into account the Commissioning Report submitted in accordance with Condition B21.
- A10. The Applicant must record the amount of waste (in tonnes) received at the site on a daily basis.

Waste type

A11. The Applicant shall not cause, permit or allow any materials or waste generated outside the site to be received at the site for storage, treatment, processing, reprocessing, or disposal on the site, except as expressly permitted by an EPL.

DEMOLITION

A12. The Applicant shall ensure that all demolition work is carried out in accordance with *Australian Standard AS 2601:2001: The Demolition of Structures*, or its latest version.

SURRENDER OF CONSENT

A13. In order for the development of land to proceed in a coordinated and orderly manner and to avoid potential conflicts with this consent, the Applicant shall and in the manner prescribed by clause 97 of the Regulation, surrender the development consents described in Table 1 within 14 days of the issue of a Construction Certificate for the Development.

Table 1 - Consents to be surrendered

Development A	Development Application No. DA-96-305		
Land	45 Tattersall Road, Kings Park		
description			
Development	Metal recycling facility on the southern portion of the site.		
Description			
Date	27 November 1996		
Development Application No. 10204 of 2000			
Land	45 Tattersall Road, Kings Park		
description			
Development	Establishment of a hammermill and associated components and an		
Description	approved handling capacity of 60,000 tpa on the northern portion of the		
	site.		
Date	11 May 2001		

STAGED SUBMISSION OF PLANS OR PROGRAMS

- A14. With the approval of the Secretary, the Applicant may:
 - a) submit any strategy, plan or program required by this consent on a progressive basis; and/or
 - b) combine any strategy, plan or program required by this consent.
- A15. Until they are replaced by an equivalent strategy, plan or program approved under this consent, the Applicant shall continue to implement existing strategies, plans or programs for operations on site that have been approved by previous consents or approvals.

Note:

- If the submission of any strategy, plan or program is to be staged, then the relevant strategy, plan or program must clearly describe the specific stage to which the strategy, plan or program applies, the relationship of this stage to any future stages and the trigger for updating the strategy, plan or program.
- There must be a clear relationship between the strategy, plan or programs that are to be combined.

OPERATION OF PLANT AND EQUIPMENT

- A16. The Applicant shall ensure that all plant and equipment used for the Development is:
 - a) maintained in a proper and efficient condition; and
 - b) operated in a proper and efficient manner.

METEOROLOGICAL MONITORING

A17. Within 14 days of the issue of a Construction Certificate for the Development, the Applicant shall install a suitable meteorological station on the site that complies with the requirements in the latest version of the *Approved Methods for Sampling of Air Pollutants in New South Wales*. The Applicant shall operate the meteorological station for the life of the Development.

PROTECTION OF PUBLIC INFRASTRUCTURE

- A18. The Applicant shall:
 - a) repair, or pay the full costs associated with repairing, any public infrastructure that is damaged by the Development; and
 - b) relocate, or pay the full costs associated with relocating, any public infrastructure that needs to be relocated as a result of the Development.

DISPUTE RESOLUTION

A19. In the event of a dispute between the Applicant and a public authority, in relation to an applicable requirement in this consent or relevant matter relating to the Development, either party may refer the matter to the Secretary for resolution. The Secretary's determination of any such dispute shall be final and binding on the parties.

PART B ENVIRONMENTAL PERFORMANCE

WASTE MANAGEMENT

- B1. Within 14 days of the issue of a Construction Certificate for the Development, the Applicant shall implement a Waste Monitoring Program for the Development. The program must:
 - a) be prepared by a suitably qualified and experienced person(s);
 - b) include suitable provisions to monitor the:
 - (i) quantity, type and source of waste received on site; and
 - (ii) quantity, type and quality of the outputs produced on site.
 - c) ensure that:
 - (i) all waste that is controlled under a tracking system has the appropriate documentation prior to acceptance at the site; and
 - (ii) staff receive adequate training in order to be able to recognise and handle any hazardous or other prohibited waste including asbestos.

SOIL AND WATER

Compliance Certificate

B2. A Section 73 Compliance Certificate under the *Sydney Water Act 1994* must be obtained from Sydney Water prior to the commencement of construction.

Pollution of waters

B3. The Development shall comply with section 120 of the POEO Act, which prohibits the pollution of waters, except as expressly provided in an EPL.

Water Management Plan

- B4. Prior to the commencement of construction of the Development, the Applicant shall prepare a Water Management Plan to the satisfaction of the Secretary. The plan must:
 - a) be prepared by a suitability qualified and experienced person(s) in consultation with the EPA;
 - b) include a detailed site water balance;
 - c) include details of water management, monitoring and incident response arrangements;
 - d) include the details of the:
 - (i) Water Management System for the site (see Condition B6);
 - (ii) Water Management System commissioning, including the time frames for each stage of the commissioning (see Condition B7);
 - (iii) Water Treatment Plant Trial, if required (see Condition B8);
 - (iv) erosion and sediment controls (see Condition B9);
 - (v) bunding (see Condition B10);
 - (vi) flood management (see Condition B11); and
 - (vii) clean water runoff areas that discharge direct to stormwater without treatment (i.e. car parks and roofs).
- B5. The Applicant shall carry out the Development in accordance with the Water Management Plan approved by the Secretary (as revised and approved by the Secretary from time to time), unless otherwise agreed by the Secretary.

Water Management System

- B6. The Applicant shall operate a Water Management System for the site. The system must:
 - a) be designed by a suitably qualified and experienced person(s) in consultation with the EPA;
 - b) include a treatment system with primary, secondary and tertiary treatment components;
 - c) be consistent with the guidance in *Managing Urban Stormwater Soils and Construction Vol. 1* (Landcom, 2004);
 - d) divert clean surface water around operational areas of the site:
 - e) include water quality monitoring that can determine the performance of the water management system against the EPL discharge limits;
 - f) include water reuse based on a risk assessment of environment and human health impacts; and
 - g) be commissioned in accordance with Condition B7.

Water Management System commissioning

- B7. The Applicant shall commission the Water Management System prior to discharging any water from the site. The commissioning must:
 - a) be completed within 2 years from the date of this consent, or within such other time agreed in writing by the Secretary;
 - b) be undertaken by a suitability qualified and experienced person(s) in consultation with the EPA:
 - c) include a program for acquiring baseline data of receiving waters and the establishment of site specific stormwater discharge criteria in the EPL;
 - d) including testing of the performance of all components of the Water Management System, including the primary, secondary, and tertiary treatment systems;
 - e) identify and implement changes to the Water Management System that may be necessary to achieve compliance with the discharge criteria in the EPL; and
 - f) include off-site trials of treatment technologies if necessary.

Water Treatment Plant trial

B8. As part of commissioning the Water Management System, the Applicant may implement off-site trials of components of the Water Management System. Any trial must be conducted by a suitably qualified and experienced person(s) in consultation with the EPA.

Erosion and sediment control

B9. The Applicant shall implement erosion and sediment control measures on-site in accordance with *Managing Urban Stormwater: Soils and Construction Vol. 1* (Landcom, 2004).

Bunding

B10. The Applicant shall store all chemicals, fuels and oils used on-site in appropriately bunded areas in accordance with the requirements of all relevant Australian Standards, and/or EPA's Storing and Handling Liquids: Environmental Protection – Participant's Manual 2007.

Flood management

- B11. The Applicant shall ensure that:
 - a) the finished floor level of any new building is a minimum of 0.5 metres above the 1 in 100 year Average Recurrence Interval flood level;
 - b) any part of a new structure below the 1 in 100 year Average Recurrence Interval flood level is designed and constructed to be compatible with flooding; and
 - c) any perimeter fence or wall does not restrict or impede the flow of overland flow.

Imported soil

- B12. The Applicant shall:
 - a) ensure that only VENM, or ENM, or other material approved in writing by the EPA is used as fill on the site;
 - b) keep accurate records of the volume and type of fill to be used; and
 - c) make these records available to the Department upon request.

Contamination

- B13. Prior to commencing any excavation works, the Applicant shall:
 - a) identify all potential contaminants that could be disturbed, mobilised and discharged to receiving waters;
 - b) detail the procedures for testing, classifying, handling, storing and disposing of contaminated water, soils and/or groundwater encountered in excavations, in particular during excavation of the stormwater detention basin; and
 - c) detail the measures for periodically testing surface water run-off that may accumulate in excavations, and the procedures for off-site disposal of contaminated water.
- B14. The Applicant shall provide a contamination report to the Department detailing any contamination investigation carried out in the immediate vicinity of the existing detention basin. This report shall be provided to the Department on completion of the works to upgrade the detention basin.

AIR QUALITY

Odour

B15. The Applicant shall ensure the Development does not cause or permit the emission of any offensive odour (as defined in the POEO Act).

Emissions limits

B16. The Applicant shall ensure that emissions from the Development do not exceed the emission limits specified in the EPL.

Air Quality Management Plan

- B17. Prior to the commencement of construction of the Development, the Applicant shall prepare an Air Quality Management Plan to the satisfaction of the Secretary. The plan must:
 - a) be prepared by a suitably qualified and experienced person(s) in consultation with the
 - b) describe the measures that would be implemented to ensure:
 - (i) all reasonable and feasible measures are employed to minimise air emissions;
 - (ii) compliance with the relevant conditions of this consent;
 - (iii) contingency measures are deployed to minimise impacts should adverse air emissions occur or appear likely to occur;
 - include well defined triggers for the deployment of construction and operational air quality measures;
 - d) include well defined triggers for ceasing or partially ceasing operations on site during adverse air quality conditions;
 - e) include an Air Quality Monitoring System to evaluate the performance of the Development commensurate with the system proposed in the Air Quality Assessment, prepared by ERM dated September 2015;
 - f) include details of the location, frequency and duration of monitoring; and
 - g) include a protocol to determine the occurrence of any exceedance of the criteria in the EPL should an exceedance occur.
- B18. The Applicant shall carry out the Development in accordance with the Air Quality Management Plan approved by the Secretary (as revised and approved by the Secretary from time to time), unless otherwise agreed by the Secretary.

Air emissions mitigation

- B19. The Applicant shall:
 - a) operate the Development so that air emissions are minimised during all meteorological conditions; and
 - b) implement best management practice, including all reasonable and feasible air and odour emissions mitigation measures to minimise emissions from the Development, including but not limited to:
 - installation of an Emissions Collection System servicing the hammer mill that is capable of achieving emission control performance equivalent to the system described in the Air Quality Assessment prepared by ERM dated September 2015;
 - (ii) operating one oxy-acetylene torch at a time;
 - (iii) operating the oxy-acetylene torch only between the hours of 9 am and 3 pm;
 - (iv) cutting any metal beam that is up to 100 millimetres thick with the shear, where possible;
 - (v) enclosure of all conveyors and conveyor transfer points;
 - (vi) dust suppression through the use of water sprays/misters;
 - (vii) sealing of on-site surfaces and regularly maintaining them to prevent dust reentrainment from vehicle movements and other equipment use; and
 - (viii) installation of appropriate dust screens at the property boundaries.

Emissions Collection System commissioning

- B20. The Applicant shall commission the Emissions Collection System for the hammer mill. The commissioning must:
 - a) be undertaken by a suitability qualified and experienced person(s) in consultation with the EPA;

- b) test the performance of the system against the performance parameters set out in the Air Quality Assessment prepared by ERM dated September 2015; and
- c) identify and implement any changes to the system that may be necessary to achieve environmental air quality performance commensurate with that set out in the Air Quality Assessment prepared by ERM dated September 2015.

Commissioning Report

B21. The Applicant shall submit to the Secretary a Commissioning Report detailing the outcomes of the commissioning of the Emissions Collection System for the hammer mill.

Construction emissions mitigation

- B22. During construction, the Applicant shall ensure that:
 - a) all vehicles on site do not exceed a speed of 30 kilometres per hour:
 - b) all loaded construction vehicles entering or leaving the site have their loads covered; and
 - c) all construction vehicles leaving the site are cleaned of dirt, sand and other materials before they leave the site, to avoid tracking the materials on public roads.

Stockpile management

B23. The Application shall manage stockpiles of scrap metal and processed material to ensure air emissions are minimised.

EXPLOSION LIMITS

Airblast overpressure

- B24. The Applicant shall undertake all reasonable and feasible measures necessary to prevent explosions from occurring at the Premises.
- B25. The Applicant shall ensure that the airblast overpressure level from any explosions on the premises does not exceed 120dB (Lin Peak) when measured at the boundary of the premises.

NOISE AND VIBRATION

Noise criteria

B26. The Applicant shall ensure that noise generated by the construction and/or operation of the Development does not exceed the noise criteria in Table 2.

Table 2: Noise criteria (dB(A))

Location	Noise criteria (dB(A))			
	Day	Evening	Morning	Shoulder
	L _{Aeq (15 minute)}	L _{Aeq (15 minute)}	L _{Aeq (15 minute)}	L _{Aeq (1 minute)}
189 Sunnyholt Road	46	46	46	58

Noise compliance measurement

B27. Noise generated by the Development is to be measured in accordance with the relevant requirements and exemptions (including certain meteorological conditions) of the latest version of the *NSW Industrial Noise Policy*.

Vibration criteria

B28. The Applicant shall ensure that vibration resulting from the Development does not exceed the continuous or impulsive vibration criteria in EPA's Assessing Vibration: A Technical Guideline (February 2006) at residential receivers.

Noise Management Plan

- B29. Prior to the commencement of construction of the Development, the Applicant shall prepare a Noise Management Plan to the satisfaction of the Secretary. The plan must:
 - a) be prepared by a suitably qualified and experienced persons(s) in consultation with the EPA:
 - b) describe the measures that would be implemented to ensure:
 - (i) all reasonable and feasible measures are employed to minimise noise impacts;

- (ii) the installation and maintenance of appropriate physical noise barriers;
- (iii) air handling devices are designed and located to minimise noise impacts;
- (iv) truck drivers are aware of suitable truck noise mitigation measures;
- (v) contingency measures are deployed to minimise impacts should an exceedence of the criteria occur or appear likely to occur; and
- (vi) compliance with the relevant conditions of this consent;
- include a Noise Monitoring Program to evaluate the performance of the Development;
 and
- d) include a protocol to determine the occurrence of an exceedence of the criteria in this consent should such an exceedence occur.
- B30. The Applicant shall carry out the Development in accordance with the Noise Management Plan approved by the Secretary (as revised and approved by the Secretary from time to time), unless otherwise agreed by the Secretary.

Construction and operation hours

B31. The Applicant shall comply with the construction and operation hours in Table 3 unless otherwise agreed to in writing by the Secretary.

Table 3: Hours of Construction and Operation

Activity		Day	Hours
Construction		Monday – Friday	7 am to 6 pm
		Saturday	8 am to 1 pm
		Sunday & Public Holidays	Nil
	Oxy-acetylene torch	Monday – Saturday	9 am to 3 pm
Operation	cutting All other activities	Sunday & Public Holidays	Nil
Operation		Monday – Saturday	6 am to 9 pm
		Sunday & Public Holidays	Nil

B32. Despite condition B31, the delivery of material to the site may occur at any time, if that delivery is required by police or other authorities; and/or of there is an on-site emergency that poses an immediate danger to personnel or equipment; and/or the operation or personnel or equipment are endangered. In such circumstances, prior notification shall be provided to the EPA and affected residents as soon as possible, or within a reasonable period in the case of emergency.

Noise mitigation

B33. The Applicant shall:

- a) implement best management practice, including all reasonable and feasible noise management and mitigation measures to prevent and minimise operational, low frequency and traffic noise generated by the Development;
- b) minimise the noise impacts of the Development during adverse meteorological conditions:
- c) maintain the effectiveness of any noise suppression equipment on plant at all times and ensure defective plant is not used operationally until fully repaired; and
- d) regularly assess noise monitoring data and relocate, modify and/or stop operations to ensure compliance with the noise criteria in this consent.

TRAFFIC AND ACCESS

- B34. The Applicant shall ensure that:
 - a) site access, driveways and parking areas are constructed and maintained in accordance with the latest versions of *Australian Standard AS 2890.1* and *AS 2890.2*;
 - b) the swept path of the longest vehicle entering and exiting the subject site, as well as manoeuvrability through the site, is in accordance with AUSTROADS Guide to Road Design:
 - the Development does not result in any vehicles parking or queuing on the public road network:
 - d) all vehicles are wholly contained on site before being required to stop;
 - e) all loading and unloading of heavy vehicles is carried out on-site;

- f) the proposed turning areas in the car park are kept clear of any obstacles, including parked cars, at all times; and
- g) all vehicles enter and leave the site in a forward direction.

HAZARD AND RISK

Fire management

B35. The Applicant shall:

- a) implement suitable measures to minimise the risk of fire on-site including but not limited to the recommendations in the *Preliminary Hazard Analysis of Sell & Parker Pty Ltd Metal Recycling Facility Expansion* prepared by Arriscar dated 10 March 2014;
- b) ensure the height of any stock pile of shredder floc does not exceed 4 metres;
- c) extinguish any fires on-site promptly; and
- d) maintain adequate fire-fighting capacity on-site.

Emergency Response

- B36. The Applicant shall prepare and implement an emergency response plan for the site. The plan must:
 - a) include a risk assessment of likely incidents that could occur on-site (e.g. spills, explosion, fire and flood) based on the activities being undertaken, site risks and consequence to the receiving environment;
 - b) include the early warning flood readiness and evacuation plan for the site;
 - c) document the systems and procedures to deal with the types of incidents identified including relevant incident notification procedures; and
 - d) be accessible on the site at all times.

VISUAL AMENITY

Lighting

B37. All external lighting associated with the Development shall be mounted, screened, and directed in such a manner so as not to create a nuisance to the surrounding environment, properties and roadways. The lighting shall be the minimum level of illumination necessary and shall comply with *Australian Standard AS 4282 1997*.

Signage

B38. The Applicant shall install any new signage in consultation with Council.

Note: This condition does not apply to signage identified as exempt or complying development in State Environmental Planning Policy (Exempt and Complying Development Codes) 2008.

Landscaping

- B39. Prior to the commencement of construction of the Development, the Applicant shall prepare a Landscape Management Plan to the satisfaction of the Secretary. The plan shall:
 - a) be prepared by a suitably qualified and experienced person(s);
 - detail the landscaping measures including vegetation that would be implemented to minimise the visual impact of the Development, particularly from adjoining premises and public vantage points;
 - c) describe the measures to be implemented to protect and retain the mature trees along the northern boundary of the site; and
 - d) include measures for monitoring and maintenance of revegetated areas.
- B40. The Applicant shall carry out the Development in accordance with the Landscape Management Plan approved by the Secretary (as revised and approved by the Secretary from time to time), unless otherwise agreed by the Secretary.

HERITAGE

B41. The Applicant shall cease all works on site in the event that any Aboriginal cultural object(s) or human remains are uncovered onsite. The NSW Police, the Aboriginal Community and the

OEH are to be notified. Works shall not resume in the designated area until consent in writing from the NSW Police and/or the OEH has been obtained.

SECURITY

- B42. The Applicant shall:

 - install and maintain a perimeter fence and security gates on the site; and ensure that the security gates on site are locked whenever the site is unattended. b)

PART C ENVIRONMENTAL MANAGEMENT, REPORTING AND AUDITING

ENVIRONMENTAL MANAGEMENT

Construction Environmental Management Plan

- C1. Prior to the commencement of construction of the Development, the Applicant shall prepare a Construction Environmental Management Plan to the satisfaction of the Secretary. The Plan must:
 - a) be prepared by a suitably qualified and experienced person(s);
 - b) describe all activities to be undertaken on the site during construction, including a clear indication of construction stages;
 - c) identify the statutory approvals that apply to the Development;
 - outline all environmental management practices and procedures to be followed during construction (e.g. construction traffic management and construction noise and vibration management), including all reasonable and feasible mitigation measures to protect the amenity of the surrounding environment;
 - e) detail how the environmental performance of construction will be monitored, and what actions will be taken to address identified adverse environmental impacts;
 - f) describe of the roles and responsibilities for all relevant employees involved in construction;
 - g) include arrangements for community consultation and complaints handling procedures during construction; and
 - h) consolidate the construction related parts of any management plans and monitoring programs required in the conditions of this consent;
- C2. The Applicant shall carry out the development in accordance with the Construction Environmental Management Plan approved by the Secretary (as revised approved by the Secretary from time to time), unless otherwise agreed by the Secretary.

Operational Environmental Management Strategy

- C3. Within 6 months of the date of this consent, the Applicant shall prepare an Operational Environmental Management Strategy to the satisfaction of the Secretary. This strategy must:
 - a) be prepared by a suitably qualified and experienced person(s);
 - b) provide a strategic framework for environmental management of the Development;
 - c) identify the statutory approvals that apply to the Development;
 - d) describe the role, responsibility, authority and accountability of all key personnel involved in the environmental management of the Development;
 - e) describe in general how the environmental performance of the Development would be monitored and managed; and
 - f) describe the procedures that would be implemented to:
 - (i) keep the local community and relevant agencies informed about the operation and environmental performance of the Development;
 - (ii) receive, handle, respond to, and record complaints;
 - (iii) resolve any disputes that may arise;
 - (iv) respond to any non-compliance; and
 - (v) respond to emergencies.
- C4. The Applicant shall carry out the Development in accordance with the Operational Environmental Management Strategy approved by the Secretary (as revised approved by the Secretary from time to time), unless otherwise agreed by the Secretary.

Management plan requirements

- C5. The Applicant shall ensure that the environmental management plans/strategies required under this consent are prepared in accordance with any relevant guidelines and include:
 - a) detailed baseline data:
 - b) a description of:
 - (i) the relevant statutory requirements (including any relevant approval, licence or lease conditions);
 - (ii) any relevant limits or performance measures/criteria;

- (iii) the specific performance indicators that are proposed to be used to judge the performance of, or guide the implementation of, the Development or any management measures;
- (iv) the measures that would be implemented to comply with the relevant statutory requirements, limits, or performance measures/criteria;
- c) a program to monitor and report on the:
 - (i) impacts and environmental performance of the Development;
 - (ii) effectiveness of any management measures;
 - (iii) a contingency plan to manage any unpredicted impacts and their consequences;
 - (iv) a program to investigate and implement ways to improve the environmental performance of the Development over time;
- d) a protocol for managing and reporting any:
 - (i) incidents:
 - (ii) complaints;
 - (iii) non-compliances with statutory requirements; and
 - (iv) exceedances of the impact assessment criteria and/or performance criteria; and
 - (v) a protocol for periodic review of the plan.
- C6. The Secretary may waive some of the requirements in Condition C5 if they are unnecessary or unwarranted for particular management plans/strategies.

REPORTING

Incident reporting

C7. The Applicant shall notify, at the earliest opportunity, the Secretary and any other relevant agencies of any incident that has caused, or threatens to cause, material harm to the environment. For any other incident associated with the Development, the Applicant shall notify the Secretary and any other relevant agencies as soon as practicable after the Applicant becomes aware of the incident. Within 7 days of the date of the incident, the Applicant shall provide the Secretary and any relevant agencies with a detailed report on the incident, and such further reports as may be requested.

Regular reporting

C8. The Applicant shall provide regular reporting on the environmental performance of the Development on its website, in accordance with the reporting arrangements in any plans or programs approved under the conditions of this consent.

INDEPENDENT ENVIRONMENTAL AUDIT

- C9. Within 1 year of the date of this consent, and every 3 years thereafter, unless the Secretary directs otherwise, the Applicant shall commission and pay the full cost of an Independent Environmental Audit of the Development. This audit must:
 - a) be conducted by a suitably qualified, experienced and independent team of experts whose appointment has been endorsed by the Secretary;
 - b) led by a suitably qualified auditor, and include experts in fields specified by the Secretary;
 - c) include consultation with the relevant agencies;
 - d) assess the environmental performance of the Development and assess whether it is complying with the requirements in this consent, and any other relevant approvals and relevant EPL/s (including any assessment, plan or program required under the approvals):
 - e) review the adequacy of any approved strategy, plan or program required under the abovementioned consents; and
 - f) recommend measures or actions to improve the environmental performance of the Development, and/or any strategy, plan or program required under the consents.
- C10. Within three months of commissioning this audit, or as otherwise agreed by the Secretary, the Applicant shall submit a copy of the audit report to the Secretary, together with its response to any recommendations contained in the audit report.

Annual review

- C11. Within 1 year of the date of this consent, and every year thereafter, the Applicant shall review the environmental performance of the Development. This review must:
 - describe the Development that was carried out in the previous calendar year, and the Development that is proposed to be carried out over the next year;
 - b) include a comprehensive review of the monitoring results and complaints records of the Development over the previous calendar year, which includes a comparison of the results against the:
 - (i) the relevant statutory requirements, limits or performance measures/criteria;
 - (ii) requirements of any plan or program required under this consent;
 - (iii) the monitoring results of previous years; and
 - (iv) the relevant predictions in the EIS;
 - c) identify any non-compliance over the last year, and describe what actions were (or are being) taken to ensure compliance;
 - d) identify any trends in the monitoring data over the life of the Development;
 - e) identify any discrepancies between the predicted and actual impacts of the Development, and analyse the potential cause of any significant discrepancies; and
 - f) describe what measures will be implemented over the next year to improve the environmental performance of the Development.

Revision of strategies, plans and programs

- C12. Within 3 months of the submission of an:
 - a) annual review under Condition C11 above;
 - b) incident report under Condition C7 above;
 - c) audit under Condition C9 above; or
 - d) any modification to this consent,

the Applicant shall review, and if necessary revise, the strategies, plans, and programs required under this consent.

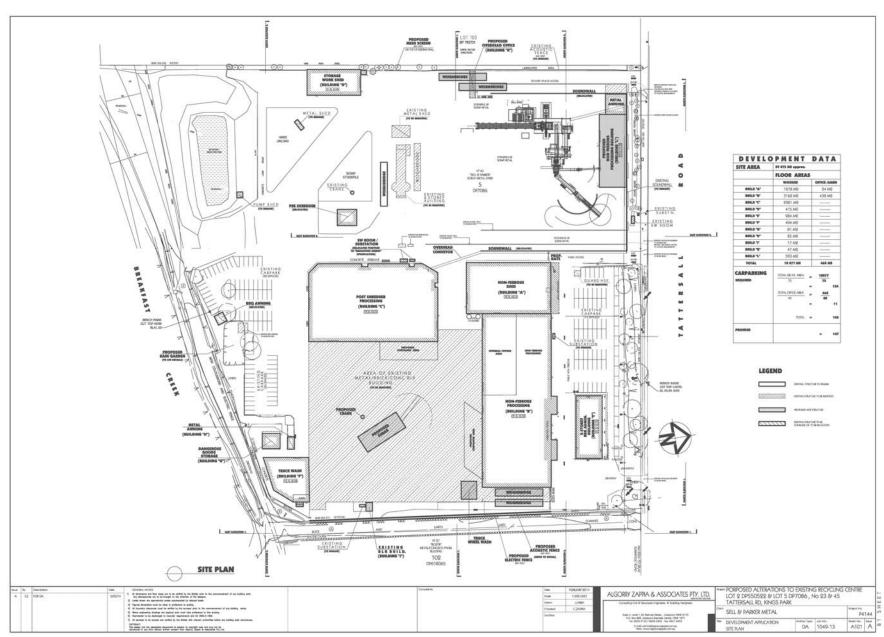
Note: This is to ensure the strategies, plans and programs are updated on a regular basis, and incorporate any recommended measures to improve the environmental performance of the Development.

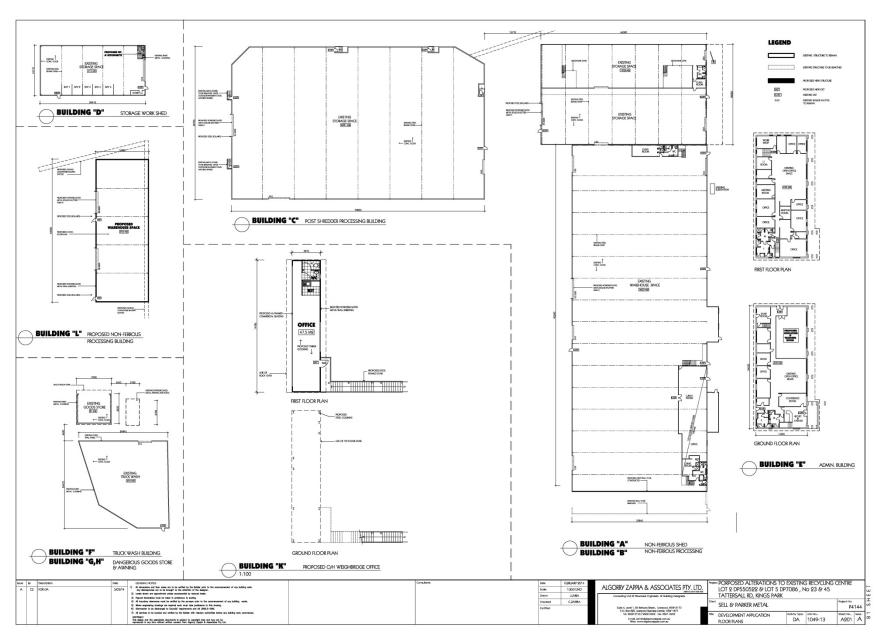
C13. The Applicant shall ensure that the operation of the Development is undertaken in accordance with all relevant updated and/or amended strategies, management plans and programs approved by the Secretary (or as revised and approved by the Secretary), unless otherwise agreed by the Secretary.

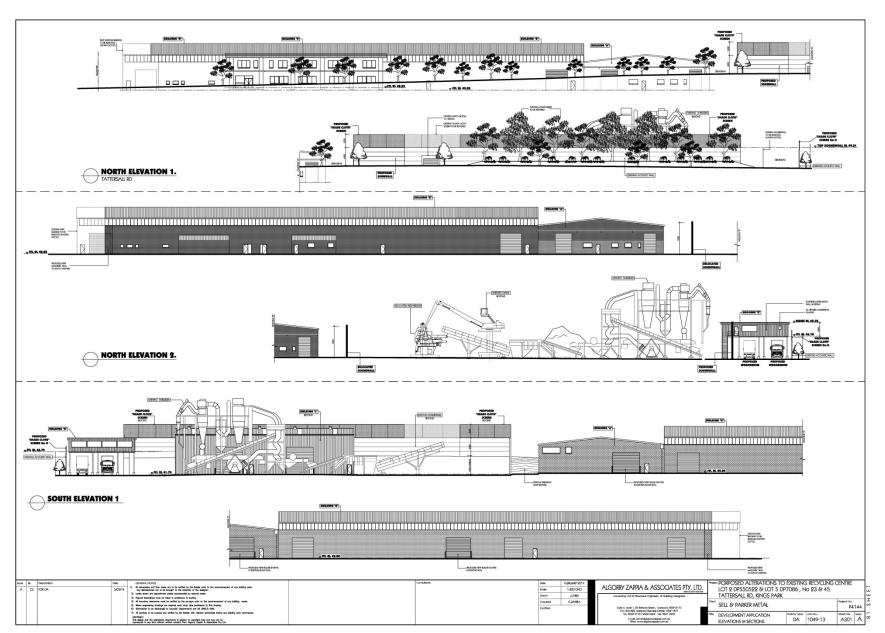
ACCESS TO INFORMATION

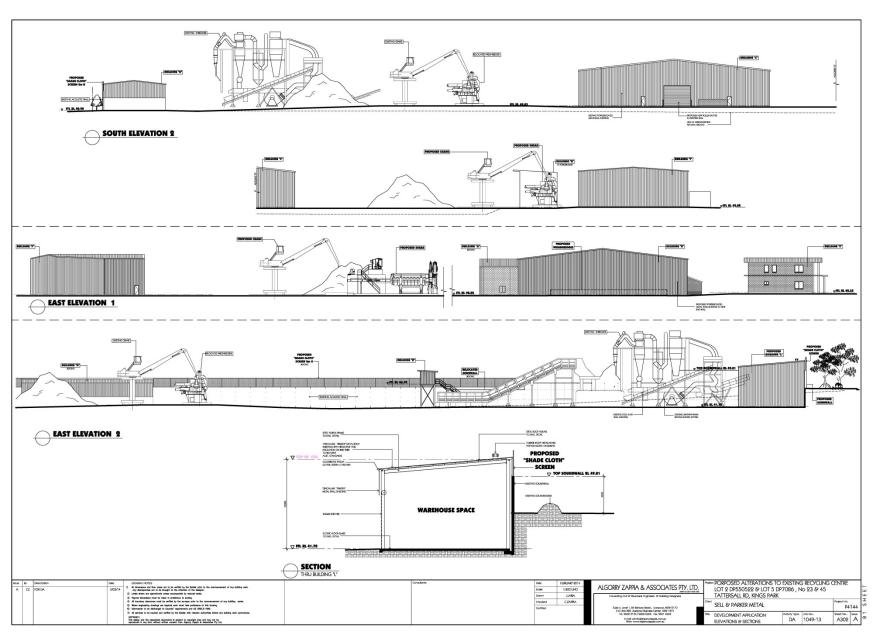
- C14. The Applicant shall:
 - a) make copies of the following publicly available on its website:
 - (i) the documents referred to in Condition A2;
 - (ii) all current statutory approvals for the Development;
 - (iii) all approved strategies, plans and programs required under the conditions of this consent;
 - (iv) a comprehensive summary of the monitoring results of the Development, reported in accordance with the specifications in any conditions of this consent, or any approved plans and programs;
 - (v) a complaints register, updated on a monthly basis;
 - (vi) the annual reviews of the Development;
 - (vii) any independent environmental audit of the Development, and the Applicant's response to the recommendations in any audit; and
 - (viii) any other matter required by the Secretary; and
 - b) keep this information up to date.

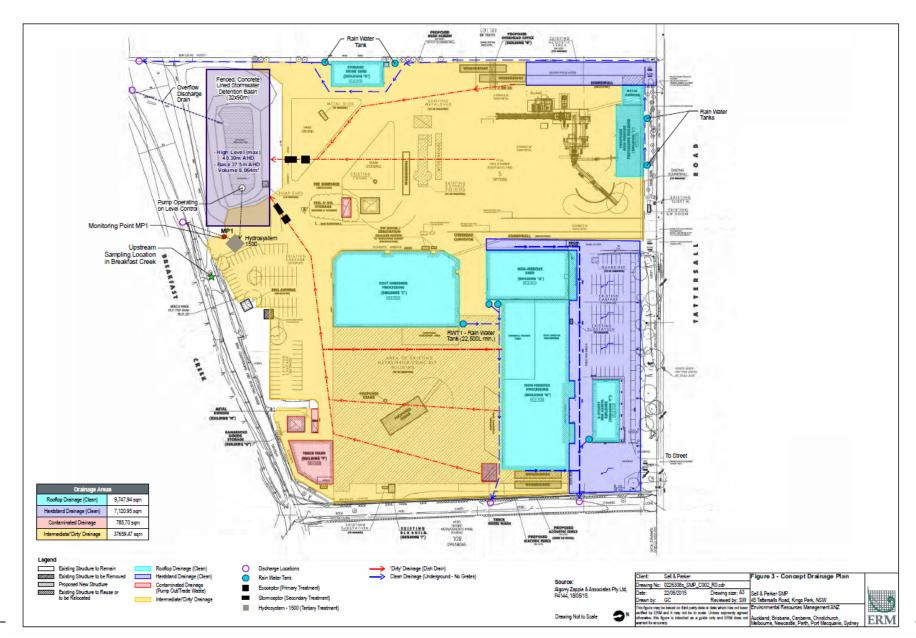
APPENDIX A – SITE AND LAYOUT PLANS











APPENDIX B – MANAGEMENT AND MITIGATION MEASURES	

Table B.1 Summary of Mitigation Measures

Issue	Potential Impact	Mitigation/ Management Measure
Ecology	The overall potential ecological impacts are considered low given the highly disturbed nature of the site. Only landscape trees separating the two current separate sites require removal. Potential impacts to threatened species are considered highly unlikely.	 The following recommendations aim to minimise ecological impacts of the proposed works: sediment control barriers will be installed at the site during construction and while earthworks are undertaken to reduce the likelihood of silted runoff into adjacent Breakfast Creek in the event of high rainfall; all vehicles are to keep to the existing and proposed access roads on-site at all times; and all work should be undertaken to prevent the spread of pests and noxious weeds in accordance with the Noxious Weeds Act 1993 and the Noxious and environmental weed control handbook - A guide to weed control in non-crop, aquatic and bushland situations (NSW Government, 2011).
Heritage (Indigenous)	Potential impacts to previously unknown indigenous artefacts or relics during ground disturbance activities.	 In accordance with the Due Diligence Code of Practice for the Protection of Aboriginal Objects in New South Wales (DECCW NSW, 2010) a conservative approach will be adopted at the site. The following mitigation measures will be implemented: all staff, contractors and others involved in the construction works would be made aware of the statutory legislation protecting sites and places of heritage significance; and all works would cease in the immediate area should any indigenous artefacts or relics be uncovered and the
Heritage (Historical)	Potential impacts to previously unknown items of historical significance during ground disturbance.	 Cultural Heritage Division of the NSW National Parks and Wildlife Service (OEH) contacted. The following mitigation measures are recommended to ensure that if any historical heritage artefacts are encountered appropriate measures are implemented: all staff, contractors and others involved in the works would be made aware of the statutory legislation protecting sites and places of heritage significance prior to works commencing; and in the event that a site or artefact (as defined by the National Parks and Wildlife Act 1974 or Heritage Act 1977) is identified during construction works, works shall cease at the location. The find shall be immediately reported to the regulator in accordance with legislation. No work shall commence in the vicinity of the find until any required approvals have been given by the regulator.
Acoustics	Noise and vibration impacts to nearby commercial premises during construction and operation.	 The following acoustic screen fencing is proposed to mitigate noise emissions from site operations to neighbouring existing and proposed new industrial premises: retain the existing acoustic screen fencing at a height of 4m, which is currently erected around the existing site northern and western boundary and along existing driveways as shown on the site drawings; and proposed new metal/colorbond and electric fence along the new eastern boundary shall be an acoustic screen fencing of 4m height In addition to the above, the noise screen will be designed with regard to the following: the extent of noise reduction required of the noise screen as a whole as perceived from any potentially

Issue	Potential Impact	Mitigation/ Management Measure
<u>, </u>		affected receiver sites;
		 any penetrations through the fabric of the noise screen will be sealed air tight;
		 all joints between noise screen panels will be sealed air tight; and
		 noise screens will have no clearance gaps underneath them.
Air Quality	Potential localised air quality impacts	The following mitigation measures will be implemented to manage potential localised air quality impacts during
	associated with increased concentrations of	construction and operation:
	TSP at nearby commercial and residential	 vehicles and equipment shall be maintained in accordance with the manufacturer's specifications;
	locations.	 additional site fencing located on the eastern boundary of the site, should include appropriate dust screen to minimise airborne dust movements; and
		• all surplus soils from excavations during construction, not reused on-site, shall be removed from site by
		covered trucks and disposed of at an appropriately licensed facility.
Greenhouse Gas	Release of GHG emissions into the	Efficiency measures which will be implemented to manage GHG emissions during construction and operation
	atmosphere.	include:
		• the site will be sealed, which will reduce the emission of GHGs from the mobile materials handling
	Based on the GHG assessment undertaken	equipment due to a more consistent driving surface and the ability to select more direct routes across the site;
	indicate that GHG emissions associated with the upgrade would represent an	• the new site design no longer requires trucks to enter the site twice but allows for one main entrance and exit point, reducing the kilometres travelled by trucks;
	increase of 0.006% on Australia's national	
	GHG emissions in 2010/11 of 563.1 Mt	additional equipment purchased for the upgrade will conform to the standards of the latest technology
	CO2-e, which is considered negligible.	including installation of conveyors to move material after processing rather than by FEL or truck;
		 post-upgrade the site has an additional capacity to recover ferrous and non-ferrous materials from the recycling processes, decreasing the need for end users to source raw materials from the extraction industries; and
		• where possible, the site will strive to continually improve the energy efficiency of its process and operations
		by implementing electricity and cost saving measures.

Issue	Potential Impact	Mitigation/ Management Measure		
Issue Soil and Water	Potential Impact Potential impacts include: accidental release/spillage of contaminants and wastewater generated on-site; earthworks resulting in potential erosional impacts; and impacts to water balance as a result of the expansion	To manage and control stormwater, the following mitigation measures are proposed: • installation of two oil/water separators for the new drainage system within the existing and expanded site area; • regular cleaning of the oil/water separators should be carried out to maintain performance; • the existing network of underground stormwater pipes, inlets and oil water separators will be cleaned and, if damaged, replaced during the site refurbishment activities;		
		 rehabilitate disturbed lands quickly; and maintain erosion and control measures for the duration of the project and until the site is successfully rehabilitated. 		
		 refuelling to occur away from drainage points, with drip trays used and spill kits available; and trade waste receptacles will be provided for the storage and disposal of all wastes generated on-site. 		

To minimise the use of potable water associated with the expansion of the site, the following measures should be implemented: on-going use of collected runoff in the stormwater basin for operation requirements is recommended, as long as the water is of a quality such that impacts to site infrastructure, the surrounding environment and the health and safety of employees is avoided; rainwater tanks may also be installed to utilise the runoff from roof spaces and would likely be best suited to providing water for personal use such as toilet flushing, reducing the requirement for mains supplied potable water; landscaped areas along the south boundary will include a range of locally endemic species to enhance the environment resulting from exposure to historical contamination during ground intrusive works. Potential risks to human health and the environment resulting from exposure to historical contamination during ground intrusive works. Potential risks to human health and the environment resulting from exposure to historical contamination during ground intrusive works. Potential risks to human health and the environment resulting from exposure to historical contamination during ground intrusive works. Potential risks to human health and the environment measures will be employed to manage potential exposure to contamination fire following management measures will be employed to manage potential exposure to contamination finds should be incorporated in the Construction Environmental Management Plan (CEMP) for the planned redevelopment of both properties; if localised contaminated soils are encountered during construction works, further investigation in the form of a Phase 1/2 Environmental Site Investigation (ESA) may be required; any imported fill must be certified at source location (e.g. quarry or property owner) as Excavated Natural Material (VENM) in accordance with the Protection of the Environment Operations Act 1997 (POEO Act); and a Hazardous Materials Register and respective Safety Data Sheets (SDSs	Issue	Potential Impact	Mitigation/ Management Measure
regularly maintained. In relation to the management of oil, lubricants and other material during operations hammermill operations,		Potential risks to human health and the environment resulting from exposure to historical contamination during ground	To minimise the use of potable water associated with the expansion of the site, the following measures should be implemented: on-going use of collected runoff in the stormwater basin for operation requirements is recommended, as long as the water is of a quality such that impacts to site infrastructure, the surrounding environment and the health and safety of employees is avoided; rainwater tanks may also be installed to utilise the runoff from roof spaces and would likely be best suited to providing water for personal use such as toilet flushing, reducing the requirement for mains supplied potable water.; landscaped areas along the south boundary will include a range of locally endemic species to enhance the portion of the riparian corridor inside the operational boundary of the redeveloped site. The following management measures will be employed to manage potential exposure to contaminants during construction and operation: a contingency for the appropriate management of potential unexpected contamination finds should be incorporated in the Construction Environmental Management Plan (CEMP) for the planned redevelopment of both properties; if localised contaminated soils are encountered during construction works, they shall be segregated and assessed for waste classification and appropriately disposed of or re-used onsite, subject to the results of testing; if significant contamination is encountered during construction works, further investigation in the form of a Phase 1/2 Environmental Site Investigation (ESA) may be required; any imported fill must be certified at source location (e.g. quarry or property owner) as Excavated Natural Material (ENM) or Virgin Excavated Natural Material (VENM) in accordance with the Protection of the Environment Operations Act 1997 (POEO Act) and the Protection of the Environment (Waste) Regulation 2005 (POEO Waste Regulation); all pollution incidents that threaten or harm the environment Operations Act 1997 (POEO Act); and
• vehicles are to be adequately drained prior to coming on the site, if possible, to minimise the			 all pollution incidents that threaten or harm the environment shall be reported immediately to relevant authorities in accordance with the Protection of the Environment Operations Act 1997 (POEO Act); and a Hazardous Materials Register and respective Safety Data Sheets (SDSs) shall be kept on site at all times and regularly maintained. In relation to the management of oil, lubricants and other material during operations hammermill operations, the following management measures will be applied:

Issue	Potential Impact	Mitigation/ Management Measure
		 vehicle; immediately after receiving a car on-site it should be confirmed that the fluid containing components have been drained/removed and that no leaks are present. If fluid containing components remain or leaks identified place drip trays and seal leaking pipes; vehicle processing area is to be bunded to provide additional protection in the event of spills or overflows; clean up spills within in the bunded area (and across the site more broadly) immediately to prevent interaction with water; ensure all fluids drained from vehicles are stored in appropriate, labelled containers to avoid the potential for cross contamination; always use funnels when transferring fluids to limit the potential for spillage; flock management – if vehicles (and other scrap metals) still contain hydrocarbons or other contaminants there is potential for contamination of the flock. Ensure that it is stored on hardstand, roofed location, with bunding to prevent entry of rainwater and upslope runoff; remove batteries and battery cable ends (that are often also constructed from lead); fuel filters to be removed and stored in a leak proof container; separate other fluids such as brake fluids, coolants, air conditioning fluid, window washing fluid, prior to recycling the vehicle; and spill kits to be stored and maintained in the car handling location.
Hazards and Risks	Potential off-site impacts include fatality, human injury or damage to property caused from activities undertaken at the site.	 4332-2004, Table 7.2). This is based upon the 3,000 L of oxygen in the store. provide one powder type extinguisher and one foam extinguisher for all bulk class 3 dangerous goods on site. This includes the storage of fuel and oil removed from vehicles prior to shredding. This recommendation assumes the recovered liquids are stored in intermediate bulk containers. maintain the height of the floc stockpile to less than 4 m, or the total volume to less than 1000 m3. This ensures the warehouse in which the floc is stored will not be a high hazard occupancy. continue with the practice of providing water cannons to provide reach to feed and processed stockpiles in
Fire and Incident	Floc material has been identified as a potential source of fire. Any uncontrolled leaks or spills have the	the event of a fire in any stockpile. The recommendations made in regards to fire protection requirements as detailed above will be implemented. To ensure incidents such as accidental spills and / or leakages from machinery are contained and managed appropriately, the following measures will be implemented.

Issue	Potential Impact	Mitigation/ Management Measure
	potential to contaminate soils within unsealed sections of the site, or be entrained in stormwater flow to the detention basin at the rear of the site. Overflow of potentially contaminated water from the detention basin, has the potential to detrimentally impact on Breakfast Creek.	 detention basin has a capacity of 1440 m3. This basin will be required to be managed in accordance with the measures identified in Section 6.6). spill kits will be available on-site and be deployed to manage and contain minor spills; all pollution incidents that threaten or harm the environment shall be reported immediately to relevant authorities in accordance with POEO Act.
Traffic and Transport	Compared against the existing traffic volumes in the vicinity of the site, the additional traffic generated by the proposed development is considered negligible and is not be expected to compromise the safety or function of the surrounding road network.	
Social and Economic Resources	overall positive impact to the local	 The following measures should be implemented to ensure positive socio-economic impacts of the proposed developed are maximised: seek to utilise local available labour force when recruiting for additional employees, including where possible those that have been affected by job losses at the Dexion site; where possible, investigate opportunities for offering apprenticeships for new work force and offer additional training to current workforce; communicate to local business and community the expected start date of construction; and any complaints received relating to site operations are to be recorded and attended to promptly.
Visual Amenity	The proposed development will not result in significant visual impacts in the vicinity of the site or neighbouring areas	 Whilst visual amenity impacts associated with the proposed development are considered negligible the following management measure will be implemented: native trees, shrubs and grass species will be planted along site boundaries, particularly the frontage with Tattersall Road, which will complement and enhance existing landscaped vegetation in accordance with the Landscape Concept Plan provided in Annex M.
Waste Management	Potential impacts include: • excessive waste being directed to	• all waste transported to and removed from the site should be done so in accordance with road and transportation legislation;

Issue	Potential Impact	Mitigation/ Management Measure
	landfill; various types of waste being generated and stored onsite, with the potential for misclassification; contaminated waste not being correctly stored or disposed; off-site impacts to soil and/or water and/or groundwater.	 in all cases, appropriately licenced transport contractors are to be engaged to transport waste material to and from the site. The contractors appointed to transport waste are to ensure they: are licenced to transport the type of waste they receive; transport the waste to a licenced facility capable of receiving the type of waste and quantity they are carrying; waste is adequately covered during transport; and the contractor transporting the waste is to ensure that completed waste data forms are provided to the waste facility upon arrival the designated site manager or an appointed responsible delegate should prepare monthly reports clearly documenting the waste that has been received and generated. These should be prepared using waste receipts that have been retained and should include: waste classification data to assess compliance with the DECCW (2009) Waste Classification Guidelines; a review of licences held by the facilities where waste has been disposed to assess/ ensure their ability to accept the waste in accordance with relevant legislation; and include any incident reports relating to waste (i.e. spills) which have occurred over that month. Any corrective actions undertaken should also be included. all waste materials which meet the specification to be reused/ recycled will be processed on-site or be taken to an approved facility, capable of accepting those materials. all other waste is to be disposed in accordance with the classification of the waste material at an approved licenced facility.

APPENDIX D MOD 1



Land and Environment Court New South Wales

Medium Neutral Citation: Sell & Parker Pty Ltd v Minister for Planning [2017]

NSWLEC 1586

Hearing dates: Conciliation conference on 19 September & 17 October

2017

Date of orders: 19 October 2017

Decision date: 19 October 2017

Jurisdiction: Class 1

Before: Maston AC

Decision: See (4) below

Catchwords: DEVELOPMENT APPLICATION: conciliation conference;

agreement between the parties; orders

Legislation Cited: Land and Environment Court Act 1979

Category: Principal judgment

Parties: Sell and Parker Pty Ltd (ACN 000 101 315) (Applicant)

Minister for Planning (Respondent)

Representation: Mr J Johnson, Allens(Applicant)

Ms L Sims, Department of Planning (Respondent)

File Number(s): 2017/126126

Publication restriction: No

JUDGMENT

1 **COMMISSIONER**: In this matter, at or after a conciliation conference, an agreement under s 34(3) of the *Land and Environment Court Act 1979* (the Court Act) was reached between the parties as to the terms of a decision in the proceedings that was acceptable to the parties. As the presiding Commissioner, I was satisfied that the decision was one that the Court could have made in the proper exercise of its functions (this being the test applied by s 34(3) of the Court Act). As a consequence, s 34(3)(a) of the Act required me to "dispose of the proceedings in accordance with the decision".

- The Court Act also required me to "set out in writing the terms of the decision" (s 34(3) (b)). The orders made to give effect to the agreement constitute that document.
- In making the orders to give effect to the agreement between the parties, I was not required to make, and have not made, any merit assessment of the issues that were originally in dispute between the parties.
- The final orders to give effect to the parties' agreement under s34(3) of the Land and Environment Court Act 1979 are:
 - (1) Leave is granted to the Applicant to rely on the following amended plans and documents:

Document	Revision Date	Prepared by: (consultant)
Drawing DA-1049-14 A101 Rev M	21/9/2017	Algorry Zappia and Associates Pty Ltd
Drawing DA-1049-14 A301 Rev H	27/9/2017	Algorry Zappia and Associates Pty Ltd
Drawing 14023-16-001-FH-01 Rev P4	25/9/2017	MJ Harvey and Associates Pty Ltd
Drawing SS15-3178-000-I	22/9/2017	Site Image (NSW) Pty Ltd
Drawing SS15-3178-101-J	22/9/2017	Site Image (NSW) Pty Ltd
Drawing SS15-3178-401-G	15/8/2017	Site Image (NSW) Pty Ltd
Drawing SS15-3178-402-I	22/9/2017	Site Image (NSW) Pty Ltd
Drawing SS15-3178-403-G	15/8/2017	Site Image (NSW) Pty Ltd
Drawing SS15-3178-404-G	22/9/2017	Site Image (NSW) Pty Ltd
Drawing SS15-3178-501-I	22/9/2017	Site Image (NSW) Pty Ltd
Town Planning Report	29/9/2017	Tim Ward (Ethos Urban)
Acoustic Report	25/9/2017	Renzo Tonin and Associates

(2) The Applicant is to pay the Respondent's costs thrown away by reason of the amended plans and documents listed above under section 97B of the *Environmental Planning and Assessment Act 1979* as agreed or assessed.

- (3) The appeal is upheld.
- (4) Modification application No. SSDMod 16_8001, is approved, subject to the conditions set out in Annexure "A".

John Maston

Acting Commissioner of the Land & Environment Court of NSW

Annexure A (75.7 KB, pdf)

Plans (8.24 MB, pdf)

DISCLAIMER - Every effort has been made to comply with suppression orders or statutory provisions prohibiting publication that may apply to this judgment or decision. The onus remains on any person using material in the judgment or decision to ensure that the intended use of that material does not breach any such order or provision. Further enquiries may be directed to the Registry of the Court or Tribunal in which it was generated.

Decision last updated: 03 November 2017

Appeal No: 2017/126126

ANNEXURE A

Sell and Parker Pty Limited v Minister for Planning

SCHEDULE 1

Application No:

SSD 5041

Applicant:

Sell and Parker Pty Ltd

Consent Authority:

Land and Environment Court of NSW

Development:

Increasing the processing capacity of the existing metal recycling facility, including reconfiguration and expansion of the facility into the adjoining site at 23-43 Tatersall Road,

Kings Park.

Date of Original

Modification:

12 November 2015

Consent:

SSD 5041 MOD 1- the modification includes amendments to

the site layout, design of buildings and structures and

alterations and additions to existing buildings and structures

SCHEDULE 2

This consent is modified as follows:

In Schedule 1

1. In the table of definitions, insert the following definitions in alphabetical order:

Expanded Operations The point at which the site receives or processes in excess

of 90,000 tonnes per calendar year of waste

FRNSW

Fire and Rescue New South Wales

NCC

National Construction Code

Waste

As defined in the POEO Act In Schedule 2

- Delete and replace Condition A2 as follows:
 - A2. The Applicant shall carry out the Development in accordance with the:
 - (a) EIS prepared by ERM dated July 2014;
 - (b) Response to Submissions report prepared by ERM dated 7 January 2015;
 - (c) Supplementary Response to Submissions prepared by Mecone dated 30 June 2015;

Appeal No: 2017/126126

- (d) Supplementary Response to Submissions prepared by Sell and Parker Pty Ltd dated 3 September 2015;
- (e) Site layout plans and drawings (See Appendix A);
- (f) Management and Mitigation Measures (see Appendix B);
- (g) Modification Application SSD 5041 MOD ·1 and accompanying document titled Statement of Environmental Effects 23-43 and 45 Tattersall Road, Kings Park dated August 2016 prepared by Higgins Planning, additional information from Higgins Planning dated 22 December 2016, further additional information from Allens and Linklaters dated 9 February 2017 and the Town Planning Report prepared by Ethos Consulting on 29 September 2017.
- 3. Insert Condition B35A as follows:

B35A. Prior to:

- (i) expanded operations;
- (ii) the issue of an Occupation Certificate; or
- (iii) the date being 6 months after the determination of MOD 1 by the Land and Environment Court,

(whichever is sooner), the Applicant must ensure that an appropriate sprinkler system and smoke detection system have been installed within the floc storage area in Building C to the satisfaction of FRNSW.

Insert Condition E35B as follows: B35B

Prior to:

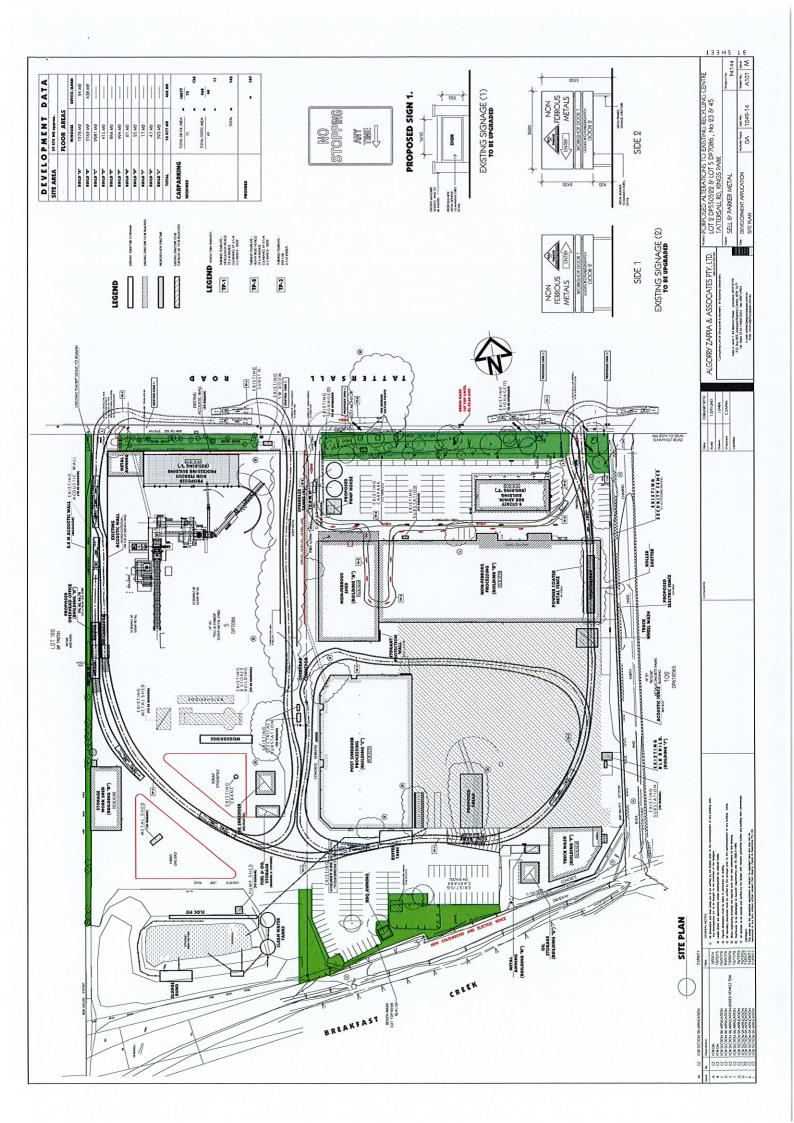
- (i) expanded operations;
- (ii) the issue of an Occupation Certificate; or
- (iii) the date being 7 months after the determination of MOD 1 by the Land and Environment Court,

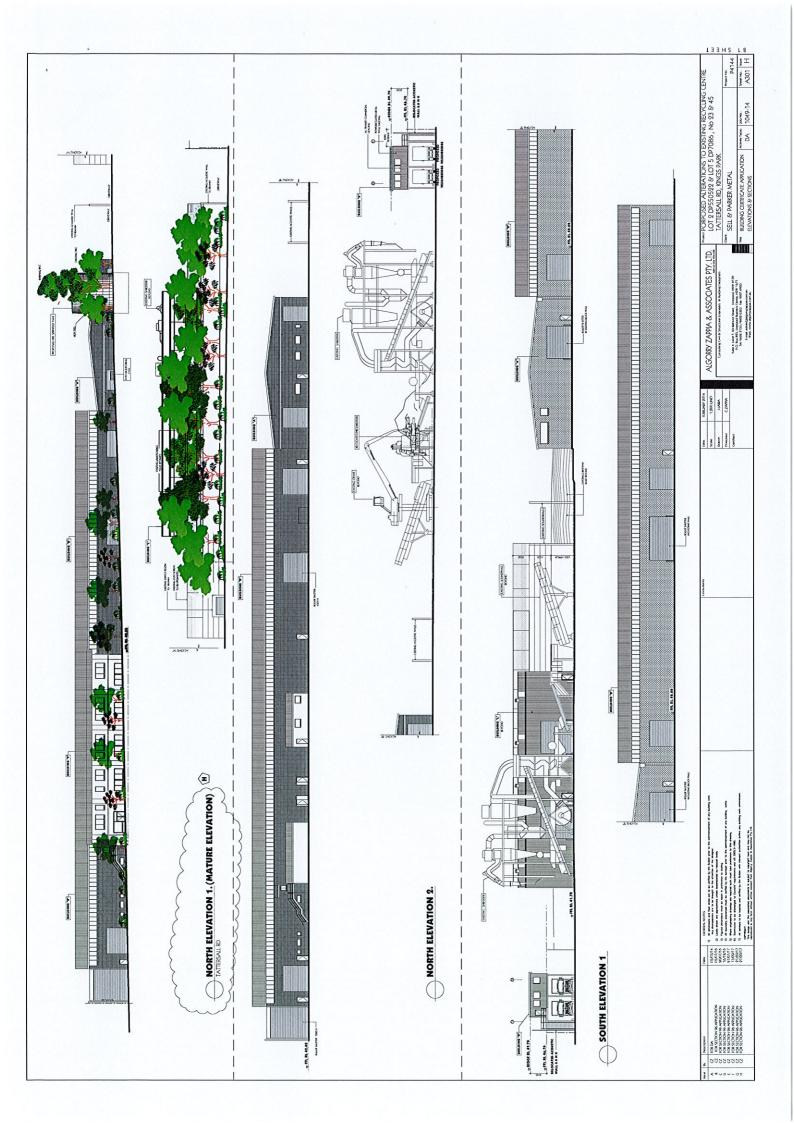
(whichever is sooner), the Applicant must ensure that all fire safety measures required by the NCC for Buildings A, B, & C (as shown on drawing 14023-16-001-FH-01 Rev P4) have been installed and verified through a Fire Safety Audit in accordance with Australian Standard 4655 – Fire Safety Audits, to the satisfaction of FRNSW.

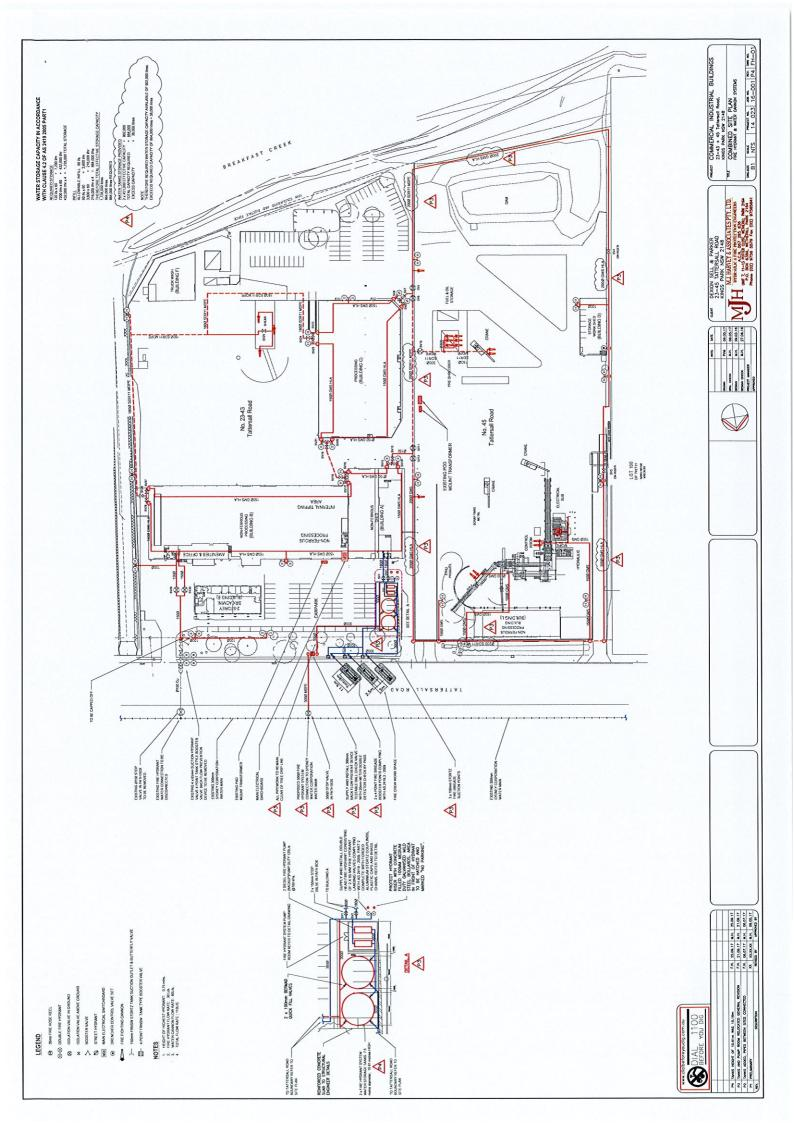
- 5. Delete Condition B19(viii) and replace as follows:
 - (viii) installation of appropriate dust screens at the property boundary and replacement of dust screens arid shade cloths at the Tattersall Road boundary of the 45 Tattersall Road site.

Appeal No: 2017/126126

6. Replace all drawings in Appendix A with the following:





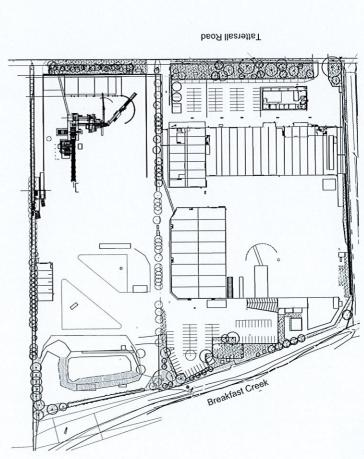


EXISTING RECYCLING CENTRE PROPOSED ALTERATIONS TO

23-43 & 45 TATTERSAL RD, KINGS PARK

LANDSCAPE

	SCALE	N/A	1:500	1:250	1:250	1:250	1:250	AS SHOWN
	DRAWING TITLE	COVERSHEET	LANDSCAPE MASTERPLAN	LANDSCAPE PLAN	LANDSCAPE PLAN	LANDSCAPE PLAN	LANDSCAPE PLAN	LANDSCAPE DETAILS
DRAWINGS	DWG NO.	000	101	401	402	403	404	501





Kay Plan:

Sell and Parker Pty Ltd

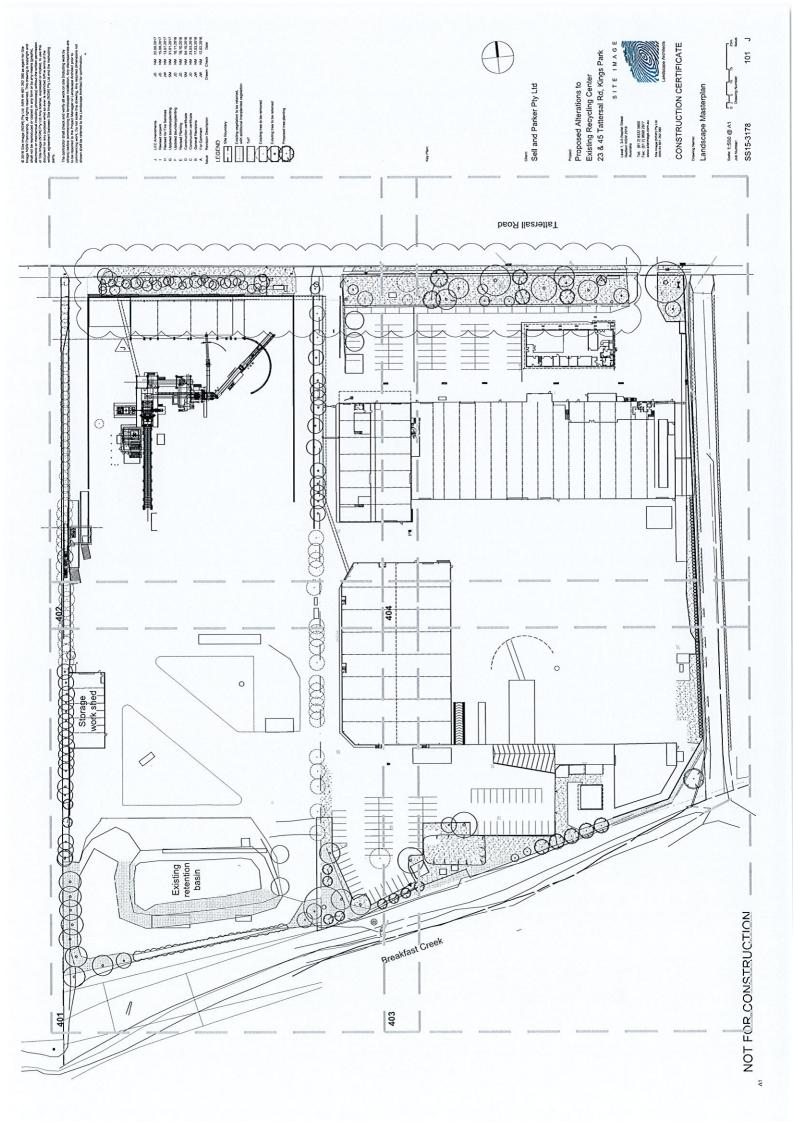
Proposed Alterations to Existing Recycling Center

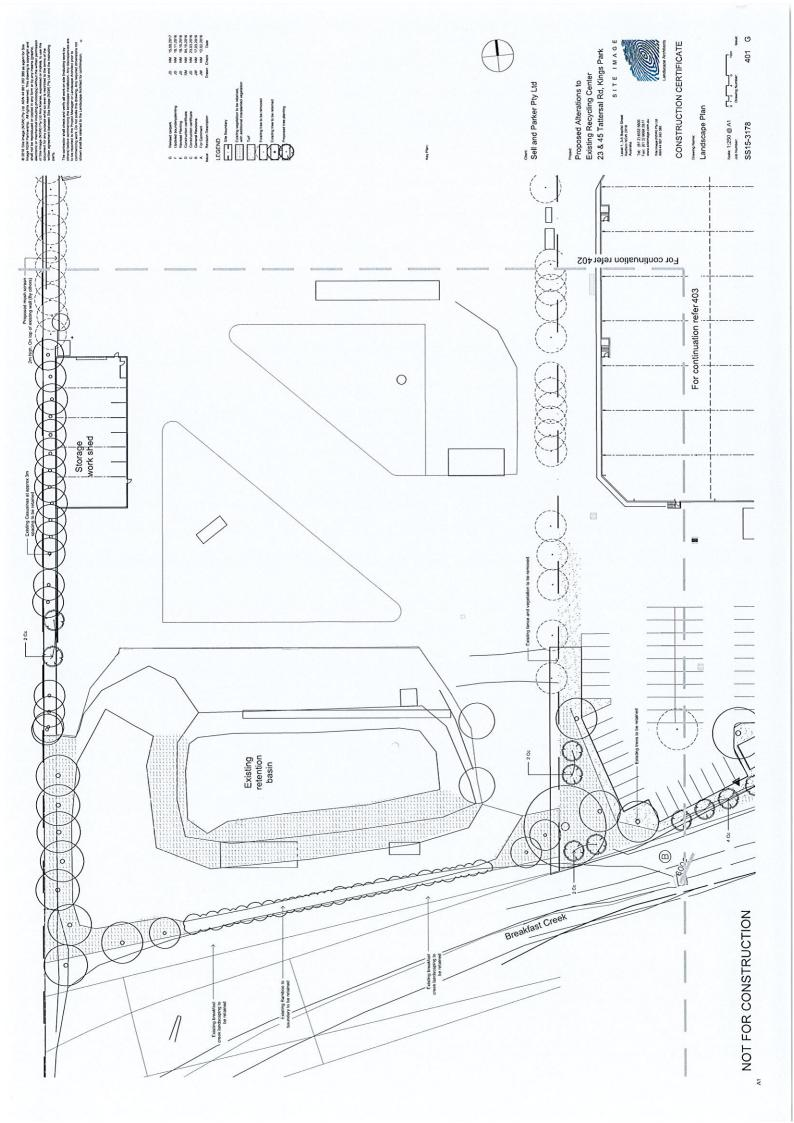
Kings Park	SITE IMAGE			Landscape Architects
23 & 45 Tattersal Rd, Kings Park	18	Level 1, 3-5 Bupilid Steed Redfern NSW 2016 Australia	Tet: (61.2) 8332 5600 Fax: (61.2) 9698 2877 www.sitelinage.com.au	Site image (NSW) Ply LId ABN 44 801 202 380

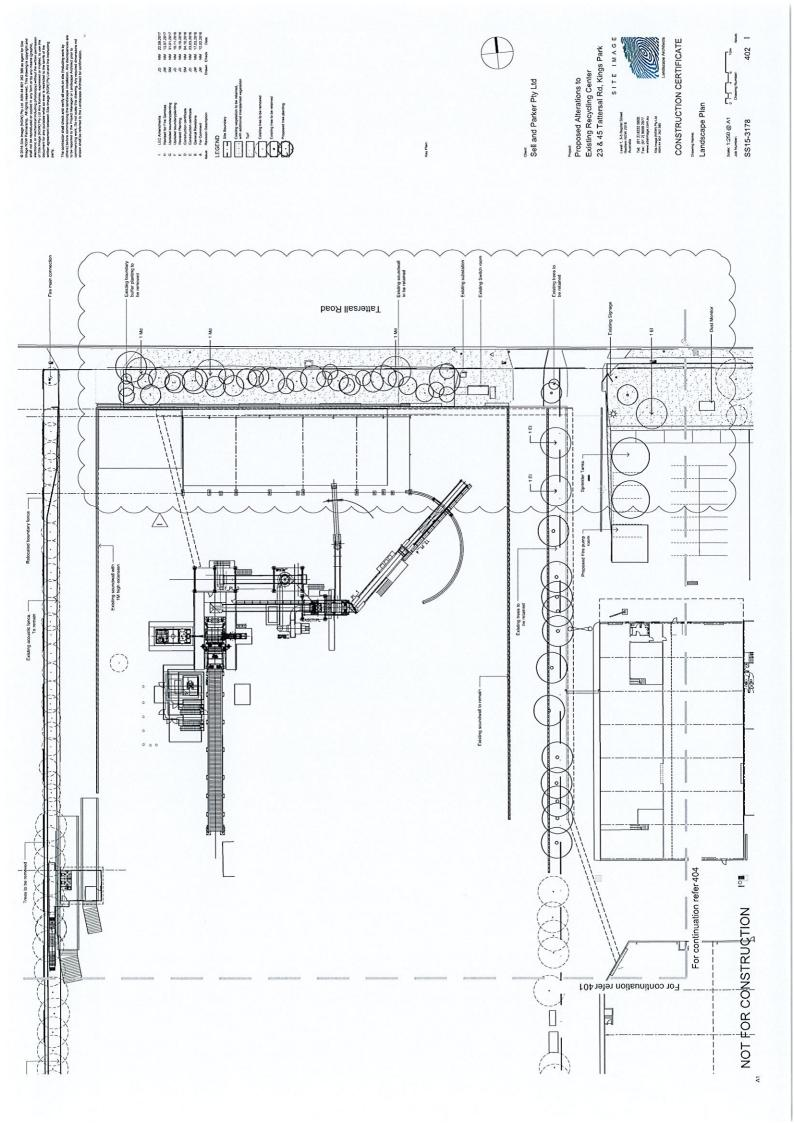
CONSTRUCTION CERTIFICATE Coversheet

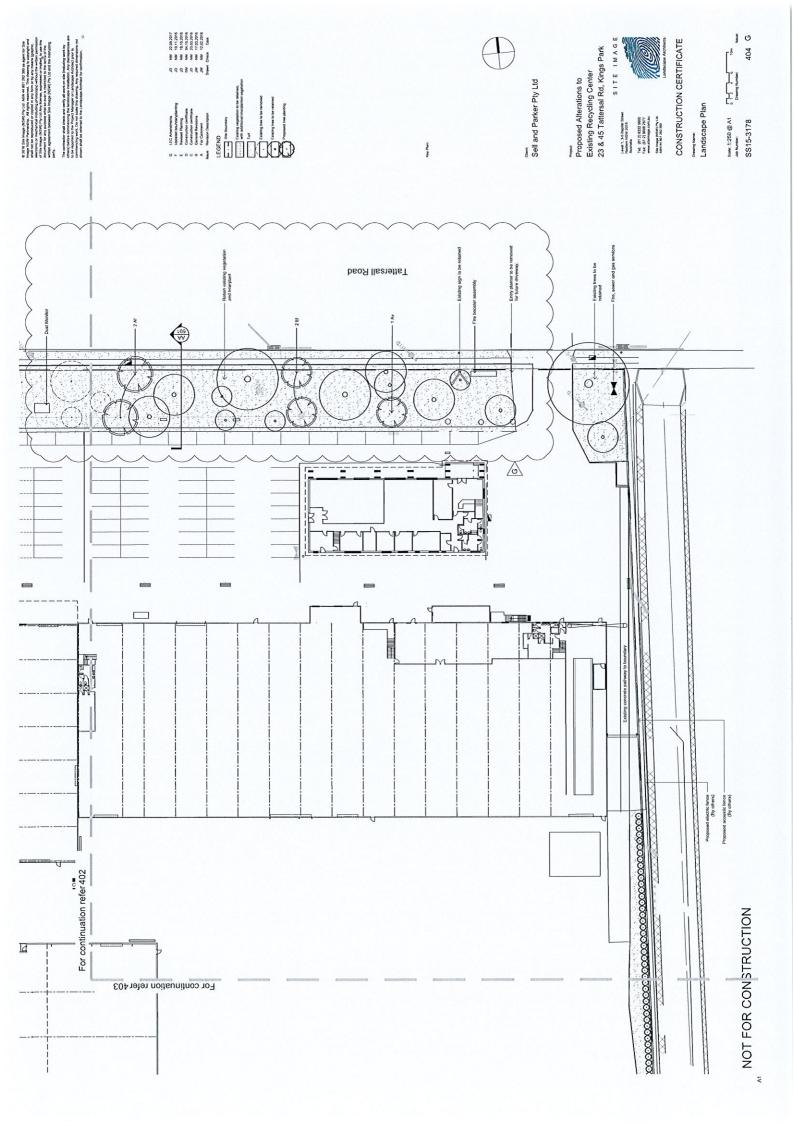
SS15-3178

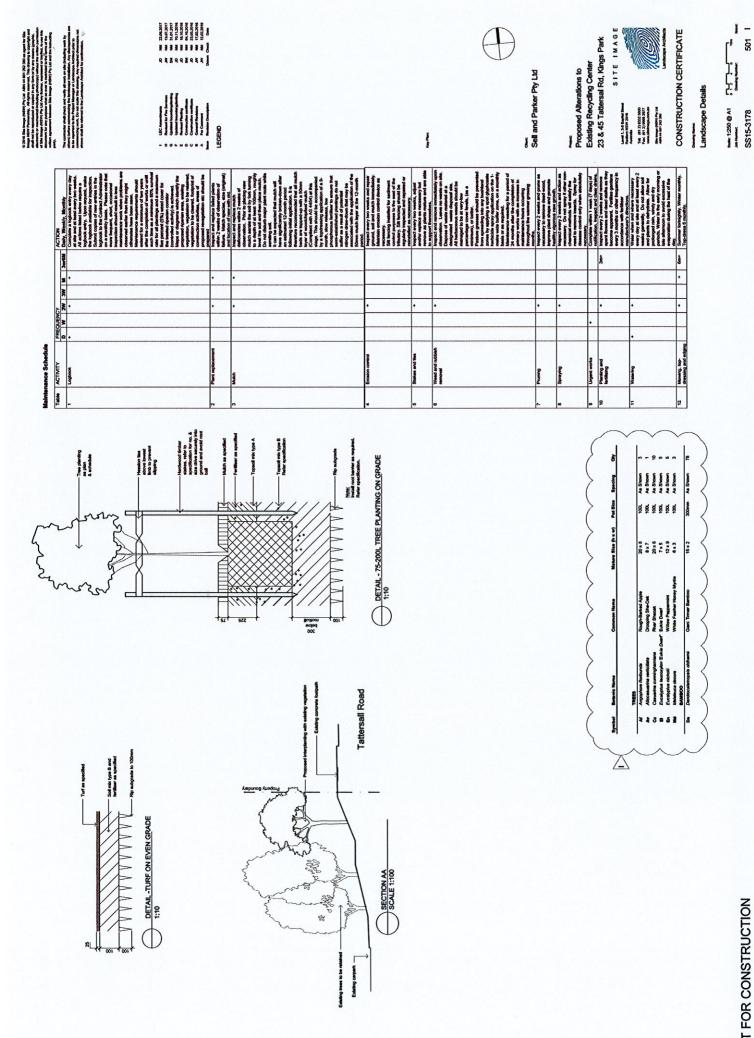
lasuo: 000











APPENDIX E MOD 2

Modification of Development Consent

Section 96(1A) of the Environmental Planning and Assessment Act 1979

As delegate for the Minister for Planning, under delegation executed on 11 October 2017, I approve the modification of the development consent referred to in Schedule 1, subject to the conditions outlined in Schedule 2.

> Chris Ritchie **Director**

Industry Assessments

Sydney 26_FEBRUARY 2018 File: EF18/663

SCHEDULE 1

Application No: SSD 5041

Sell and Parker Pty Ltd Applicant:

Consent Authority: Minister for Planning

Development: Increasing the processing capacity of the existing metal recycling facility,

including reconfiguration and expansion of the facility into the adjoining site at

23-43 Tattersall Road, Kings Park.

Date of Original Consent: 12 November 2015

Modification: SSD 5041 MOD 2 - minor amendments to the western acoustic wall, entry

weighbridge arrangements and alterations and additions to existing buildings

and structures.

SCHEDULE 2

This consent is modified as follows:

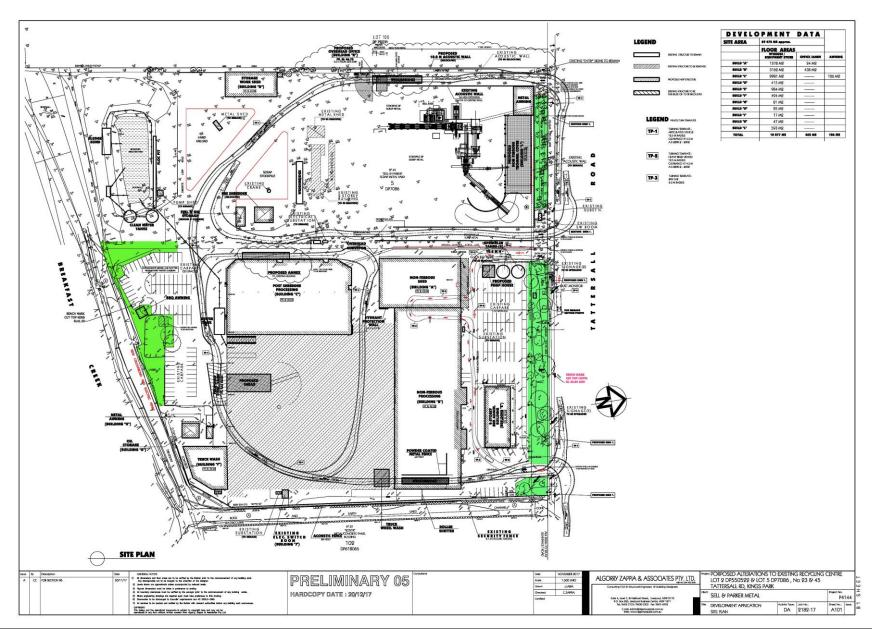
In Schedule 2

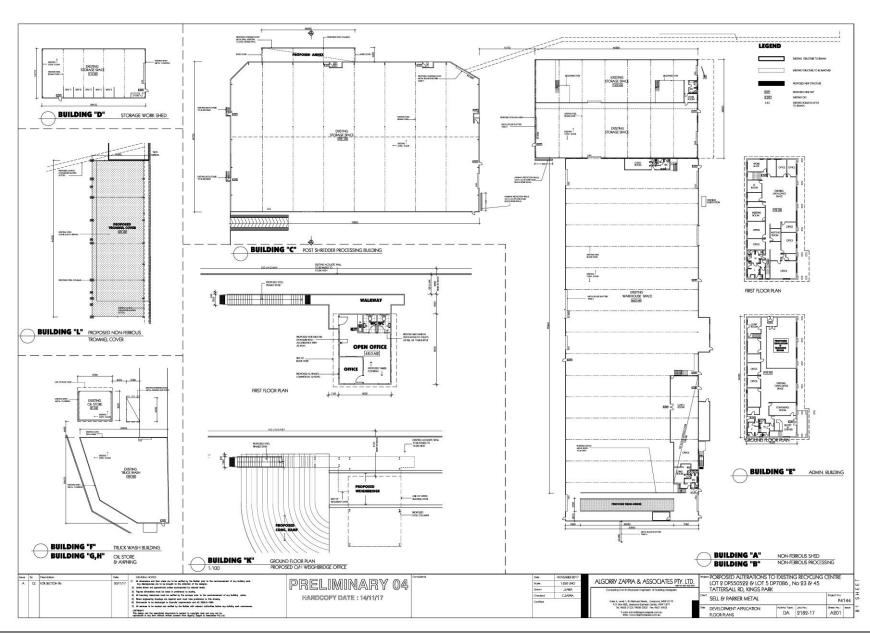
- 1. Delete Condition A2 and replace with the following:
 - A2. The Applicant shall carry out the Development in accordance with the:
 - (a) EIS prepared by ERM dated July 2014;
 - (b) Response to Submissions report prepared by ERM dated 7 January 2015;
 - (c) Supplementary Response to Submissions prepared by Mecone dated 30 June 2015;
 - (d) Supplementary Response to Submissions prepared by Sell and Parker Pty Ltd dated 3 September 2015;
 - (e) Site layout plans and drawings (See Appendix A);
 - (f) Management and Mitigation Measures (see Appendix B);
 - (g) Modification Application SSD 5041 MOD 1 and accompanying document titled *Statement of Environmental Effects 23-43 and 45 Tattersall Road, Kings Park* dated August 2016 prepared by Higgins Planning, additional information from Higgins Planning dated 22 December 2016 and further additional information from Allens and Linklaters dated 9 February 2017; and
 - (h) Modification Application SSD 5041 MOD 2 and accompanying document titled Statement of Environmental Effects 23-43 and 45 Tattersall Road, Kings Park dated December 2017 prepared by Higgins Planning.
- 2. Insert new Condition B35C immediately after Condition B35B as follows:
 - B35C. Prior to the issue of an occupation certificate for the awning annex adjacent to Building C, the Applicant must ensure that an appropriate sprinkler system has been installed within the awning annex, to the satisfaction of FRNSW.

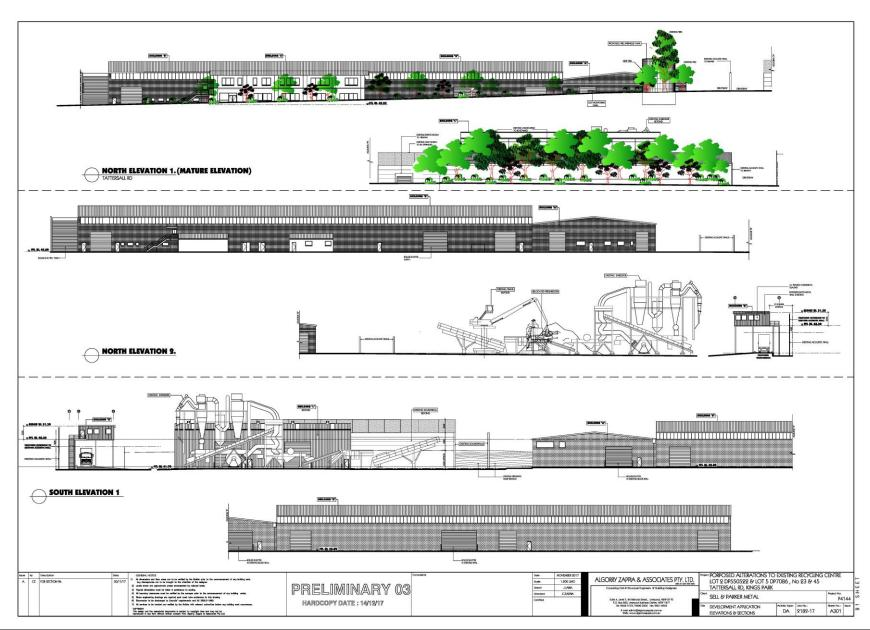
In the Appendices

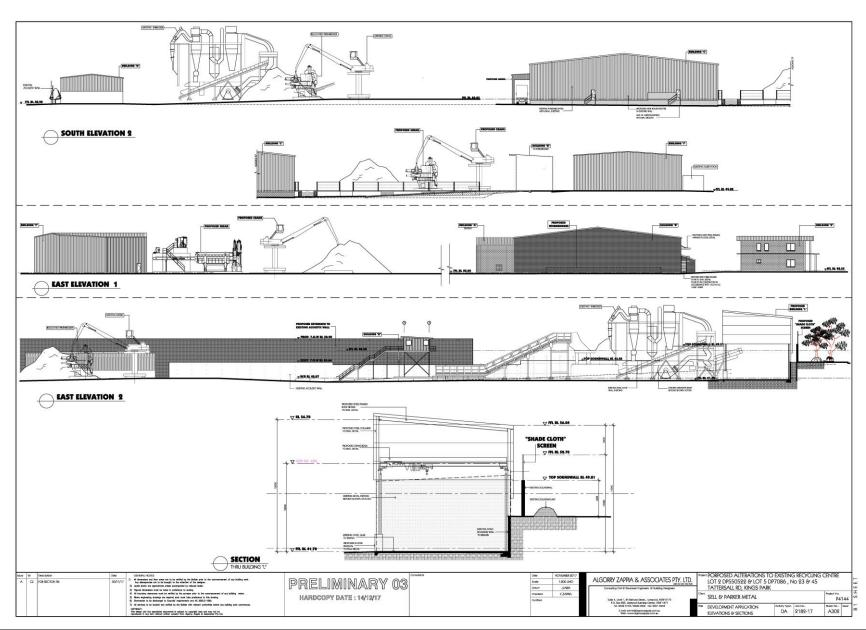
3. Delete Appendix A and replace with the following:

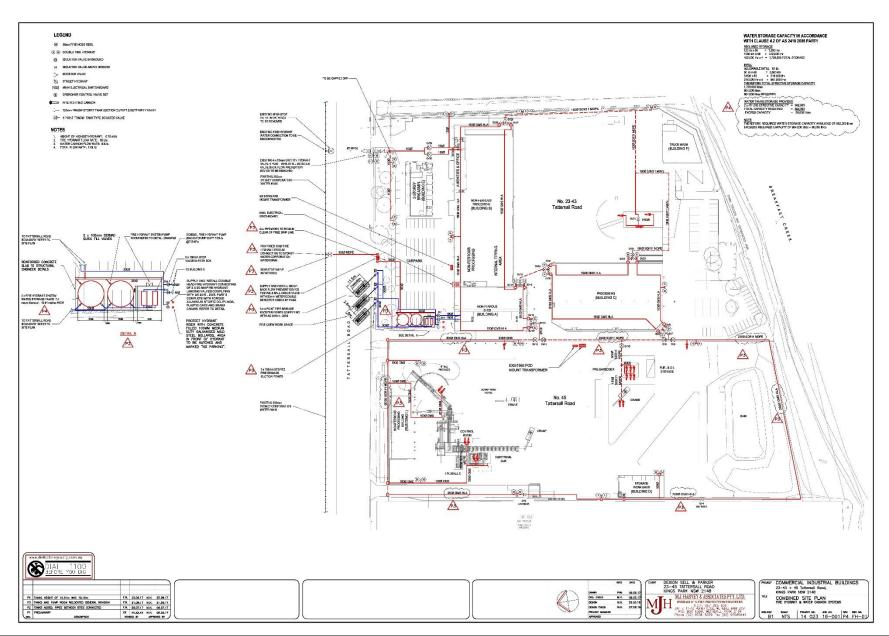
APPENDIX A: SITE LAYOUT AND PLANS











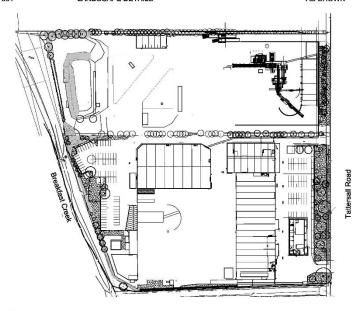
PROPOSED ALTERATIONS TO EXISTING RECYCLING CENTRE

23-43 & 45 TATTERSAL RD, KINGS PARK

LANDSCAPE

DRAWINGS

DWG NO.	DRAWING TITLE	SCALE
000	COVERSHEET	N/A
101	LANDSCAPE MASTERPLAN	1:500
401	LANDSCAPE PLAN	1:250
402	LANDSCAPE PLAN	1:250
403	LANDSCAPE PLAN	1:250
404	LANDSCAPE PLAN	1:250
501	LANDSCAPE DETAILS	AS SHOWN



NOT FOR CONSTRUCTION

D 2016 Shis Inage (M8R) Pt Ud ARN 4 650' 188: 380 as agent for Shi maps NRW Printmilly. At Infalls reasond. The dustral is conjection of shall not be repost, and or contain a may form only any neares (groups, asstronic or machinical braiding printmilly and year systems (groups, of Tible Inage (NSR) Pty List Jary Issens, aspreaded in Implies, is used doors not find any system with 30 exist is activated to the time of the work of the printmiller of the system of the system of the printmiller of the system of the system of the system of the printmiller of the system of the system of the system of the printmiller of the system of the system of the system of the printmiller of the system of the sys

The contractor shall check and to any all work on also (naturally work by often) before commonling the indicates installation. Any discrepancies to be reported to the Project Manager or Landscape Anothers prior to commencing work. Do not scale this drawing. Any required dimensions no

LEC Anadronics
 Remand cognit
 Remand cognit
 Notice of Private
 Notice

JO NW 2208201
JO NW 15.03.201
JW NW 15.07.201
JW NW 10.11.201
JO NW 16.10.201
SM NW 05.10.201
JW NW 25.06.201
JW NW 17.03.201

Key Plan:



Sell and Parker Pty Ltd

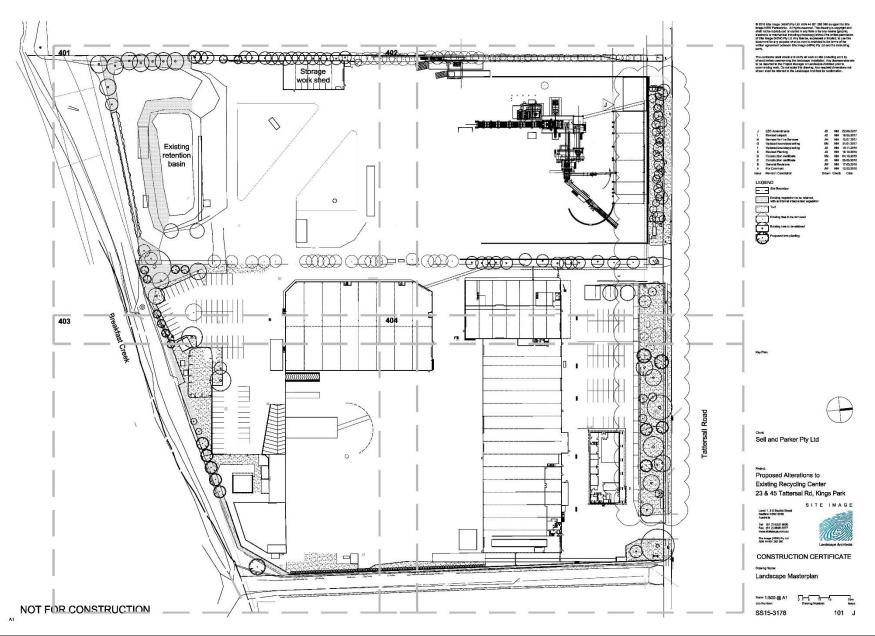
Proposed Alterations to
Existing Recycling Center
23 & 45 Tattersal Rd, Kings Park

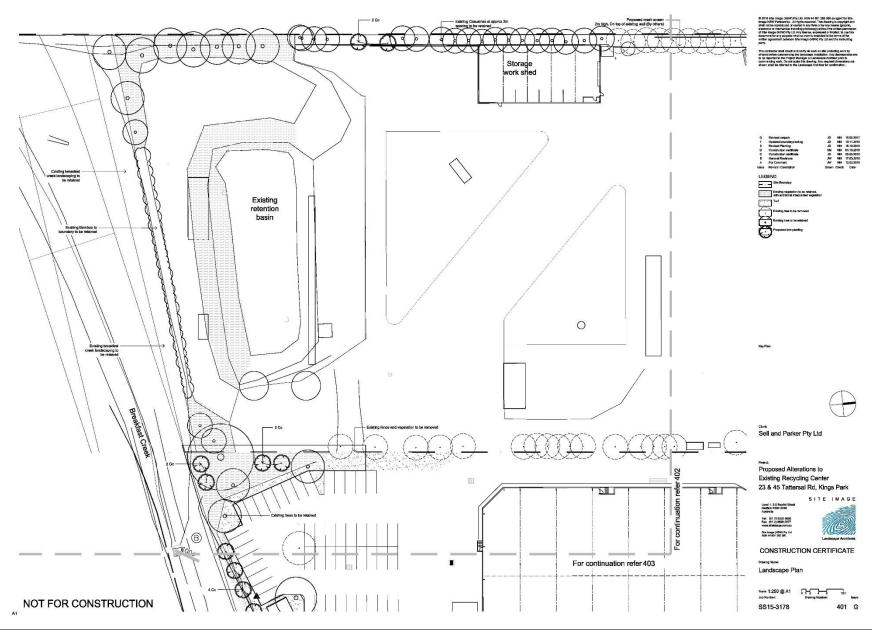
SITE IM
Local 1, 3-5 Baydet Decol
Reaftern NEW 2006
Authoria
The (81 7) 6332 6868
Fac: (81 2) 6889 6877
www.atdemup.com.au
Sta Lengu (1994) Pty List
Again 46 of 762 200

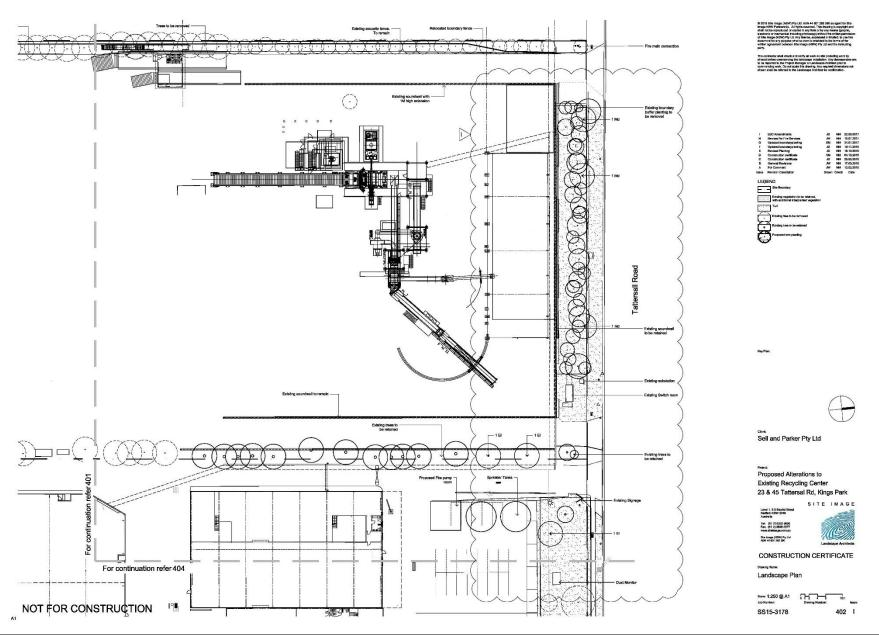
CONSTRUCTION CERTIFICATE

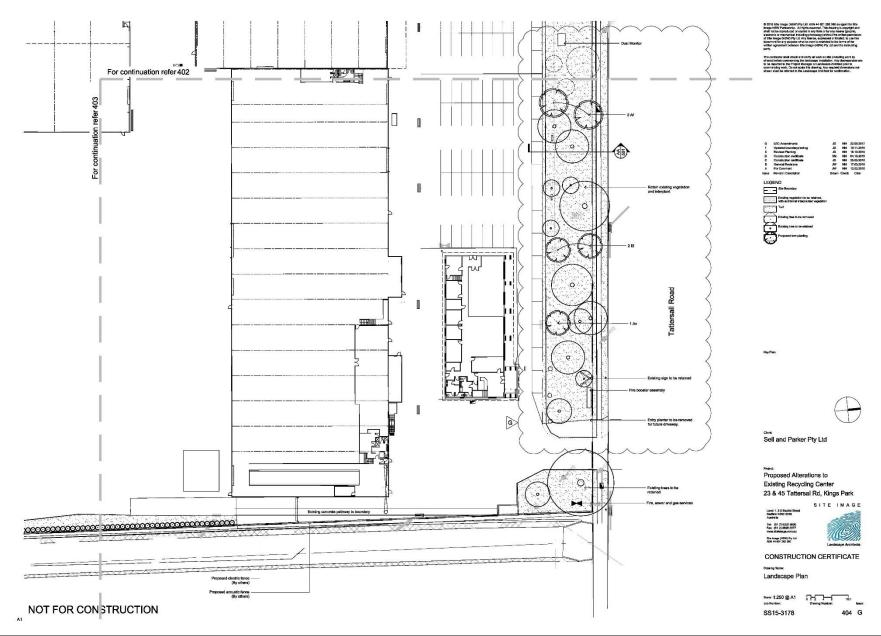
Covershe

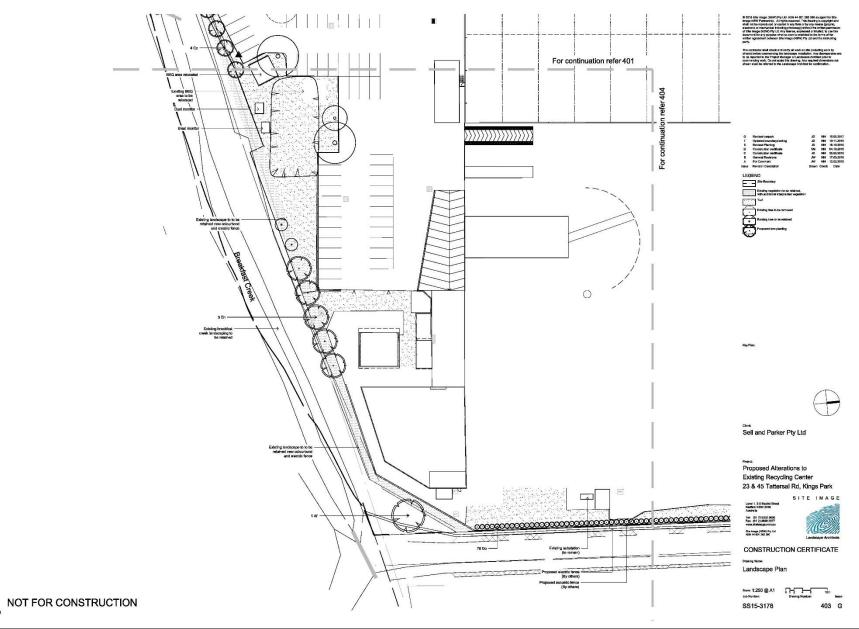
Scale: Joo Number: Develop Number: lee
SS15-3178 000

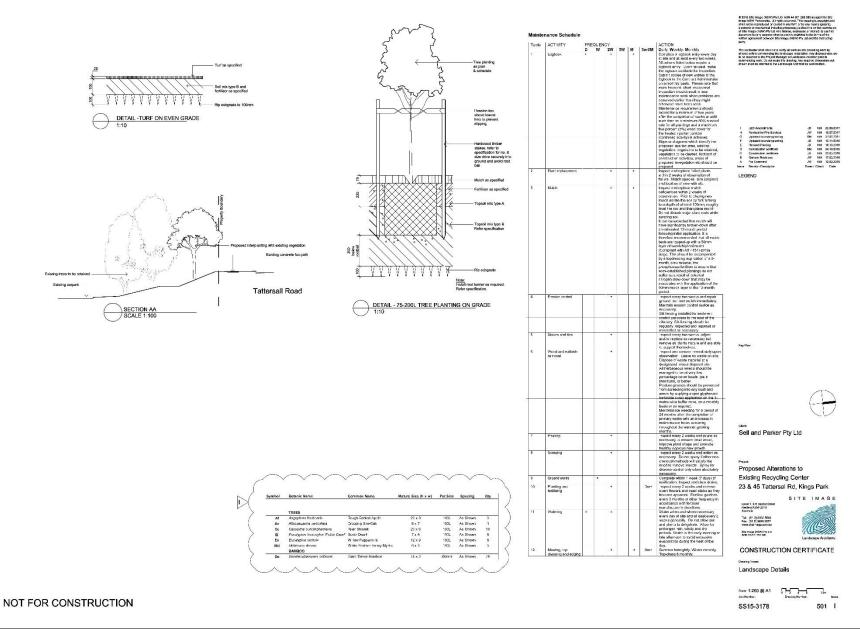












APPENDIX F MOD 3

Modification of Development Consent

Section 4.55(1A) of the Environmental Planning and Assessment Act 1979

As delegate for the Minister for Planning, under delegation executed on 11 October 2017, I approve the modification of the development consent referred to in Schedule 1, subject to the conditions outlined in Schedule 2.

Chris Ritchie Director

Industry Assessments

Sydney 29 may

2019

File: EF19/718

SCHEDULE 1

Application No:

SSD 5041

Applicant:

Sell and Parker Pty Ltd

Consent Authority:

Minister for Planning

Development:

Increasing the processing capacity of the existing metal recycling facility, including reconfiguration and expansion of the facility into the

adjoining site at 23-43 Tattersall Road, Kings Park.

Date of Original Consent:

12 November 2015

Modification:

SSD 5041 MOD 3 – changes to plant including conversion of an existing shear, realignment of the overhead conveyor and relocation of the pre-shedder, increase in operational hours for cleaning and maintenance, and administrative changes for the discharge of

wastewater.

SCHEDULE 2

This consent is modified as follows:

1. Insert the following definition in alphabetical order:

Modification Assessments

The document assessing the environmental impact of a proposed modification of this consent and any other information submitted with the following modification applications made under the EP&A Act:

- (a) Modification Application SSD 5041 MOD 1 and accompanying document titled Statement of Environmental Effects 23-43 and 45 Tattersall Road, Kings Park dated August 2016 prepared by Higgins Planning, additional information from Higgins Planning dated 22 December 2016 and further additional information from Allens and Linklaters dated 9 February 2017; and
- (b) Modification Application SSD 5041 MOD 2 and accompanying document titled Statement of Environmental Effects 23-43 and 45 Tattersall Road, Kings Park dated December 2017 prepared by Higgins Planning.
- (c) Modification Application SSD 5041 MOD 3 and accompanying document titled Section 4.55(1A) Application (SSD 5041 Mod 3), 23-43 and 45 Tattersall Road, Kings Park dated 11 February 2019 and Response to Submissions dated 4 April 2019 prepared by Arcadis Australia Pacific Pty Ltd

In Schedule 2

- 2. Delete Condition A2 and replace with the following:
 - A2. The Applicant shall carry out the Development in accordance with the:
 - (a) EIS prepared by ERM dated July 2014;
 - (b) Response to Submissions report prepared by ERM dated 7 January 2015;
 - (c) Supplementary Response to Submissions prepared by Mecone dated 30 June 2015;
 - (d) Supplementary Response to Submissions prepared by Sell and Parker Pty Ltd dated 3 September 2015:
 - (e) Modification Assessments
 - (f) Site layout plans and drawings (See Appendix A);
 - (g) Management and Mitigation Measures (see Appendix B);
- 3. Delete condition B6(e).
- 4. Delete condition B7(e)
- 5. Delete Condition B26 and replace with the following:
 - B26. The Applicant shall ensure that noise generated by the construction and/or operation of the Development does not exceed the noise criteria in Table 2.

Table 2: Noise criteria (dB(A))

Location	Noise criteria (dB(A))				
	Day LAeg (15 minute)	Evening LAeq (15 minute)	Night LAeq (15 minute)	Morning Shoulder	
				LAeg (15 minute)	LAeg (1 minute)
189 Sunnyholt	46	46	38	46	58
Road					

- 6. Delete Condition B31 and replace with the following:
 - B31. The Applicant shall ensure that noise generated by the construction and/or operation of the Development does not exceed the noise criteria in Table 3.

Table 3: Hours of Construction and Operation

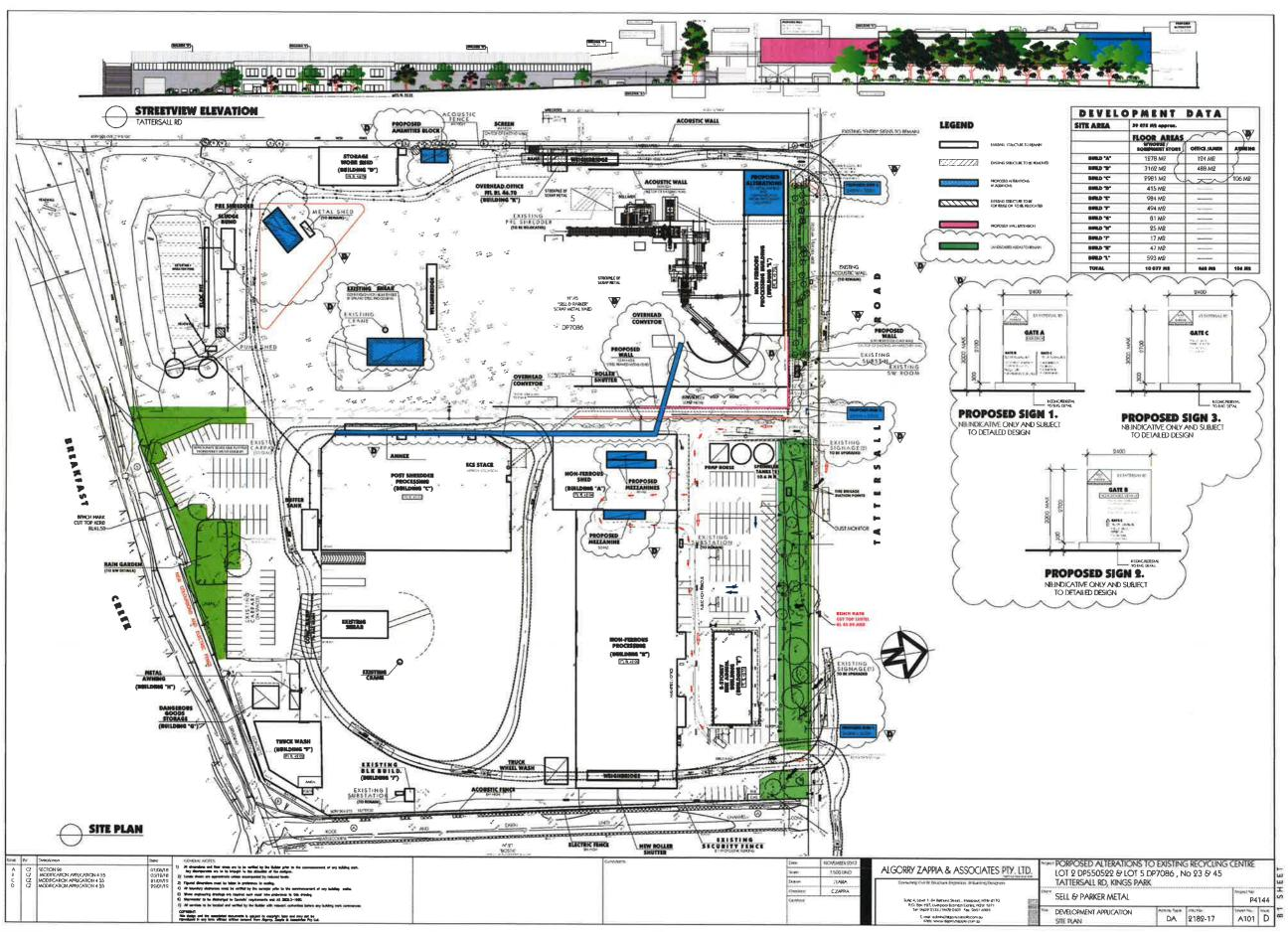
Activity		Day	Hours	
		Monday – Friday	7 am to 6 pm	
Co	onstruction	Saturday	8 am to 1 pm	
		Sunday & Public Holidays	Nil	
	Oxy-acetylene torch	Monday – Saturday	9 am to 3 pm	
	cutting	Sunday & Public Holidays	Nil	
Operation	Cleaning and	Monday – Saturday	9pm to 6 am	
Operation	maintenance	Sunday & Public Holidays	24 hours	
	All other activities	Monday – Saturday	6 am to 9 pm	
	All other activities	Sunday & Public Holidays	Nil	

- 7. Insert new Condition after B35C as follows:
 - B35D. Prior to the commencement of operation of the relocated pre-shredder the Applicant shall submit a Final Stockpile Plan to the satisfaction of the Secretary and FRNSW.

In the Appendices

8. Add new Site Plan to Appendix A.

APPENDIX A: SITE LAYOUT AND PLANS



APPENDIX G EPA LICENCE

Licence - 11555



Licence Details	
Number:	11555
Anniversary Date:	19-April

Licensee SELL & PARKER PTY LTD

MATRAVILLE NSW 2036

PO BOX 755

Premises SELL & PARKER PTY LTD 23-43 AND 45 TATTERSALL ROAD KINGS PARK NSW 2148

Scheduled Activity	
Metallurgical activities	

Fee Based Activity	Scale
Scrap metal processing	> 100000-500000 T annual
	production capacity

Region		
Waste & Resource Recovery		
59-61 Goulburn Street		
SYDNEY NSW 2000		
Phone: (02) 9995 5000		
Fax: (02) 9995 5999		
PO Box A290 SYDNEY SOUTH		
NSW 1232		





INF	ORMATION ABOUT THIS LICENCE	4
Dic	ctionary	4
Re	esponsibilities of licensee	4
Va	ariation of licence conditions	4
Du	uration of licence	4
Lic	cence review	4
Fee	ees and annual return to be sent to the EPA	4
Tra	ansfer of licence	5
Pu	ublic register and access to monitoring data	5
1	ADMINISTRATIVE CONDITIONS	6
A1	1 What the licence authorises and regulates	6
A2	Premises or plant to which this licence applies	6
А3	3 Information supplied to the EPA	6
2	DISCHARGES TO AIR AND WATER AND APPLICATIONS TO LAND	6
P1	Location of monitoring/discharge points and areas	6
3	LIMIT CONDITIONS	7
L1	Pollution of waters	7
L2	2 Concentration limits	7
L3	8 Waste	8
L4	Noise limits	g
L5	Hours of operation	10
L6	Potentially offensive odour	11
L7	Other limit conditions	11
4	OPERATING CONDITIONS	11
01	1 Activities must be carried out in a competent manner	11
02	2 Maintenance of plant and equipment	12
О3	3 Dust	12
04	4 Emergency response	12
O5	5 Processes and management	13
O6	6 Other operating conditions	13
5	MONITORING AND RECORDING CONDITIONS	13
M1	1 Monitoring records	13
M2	2 Requirement to monitor concentration of pollutants discharged	14
МЗ	3 Testing methods - concentration limits	14



Licence - 11555

M4	4 Weather monitoring	15
M5	Recording of pollution complaints	16
M6	6 Telephone complaints line	16
M7	7 Other monitoring and recording conditions	16
6	REPORTING CONDITIONS	17
R1	1 Annual return documents	17
R2	Notification of environmental harm	18
R3	3 Written report	18
R4	4 Other reporting conditions	18
7	GENERAL CONDITIONS	19
G1	Copy of licence kept at the premises or plant	19
8	SPECIAL CONDITIONS	19
E1	Air Emissions Commissioning Reports	19
E2	Post Commissioning Noise Validation Report	20
DIC	TIONARY	22
Ge	eneral Dictionary	22

Licence - 11555



Information about this licence

Dictionary

A definition of terms used in the licence can be found in the dictionary at the end of this licence.

Responsibilities of licensee

Separate to the requirements of this licence, general obligations of licensees are set out in the Protection of the Environment Operations Act 1997 ("the Act") and the Regulations made under the Act. These include obligations to:

- ensure persons associated with you comply with this licence, as set out in section 64 of the Act;
- control the pollution of waters and the pollution of air (see for example sections 120 132 of the Act):
- report incidents causing or threatening material environmental harm to the environment, as set out in Part 5.7 of the Act.

Variation of licence conditions

The licence holder can apply to vary the conditions of this licence. An application form for this purpose is available from the EPA.

The EPA may also vary the conditions of the licence at any time by written notice without an application being made.

Where a licence has been granted in relation to development which was assessed under the Environmental Planning and Assessment Act 1979 in accordance with the procedures applying to integrated development, the EPA may not impose conditions which are inconsistent with the development consent conditions until the licence is first reviewed under Part 3.6 of the Act.

Duration of licence

This licence will remain in force until the licence is surrendered by the licence holder or until it is suspended or revoked by the EPA or the Minister. A licence may only be surrendered with the written approval of the EPA.

Licence review

The Act requires that the EPA review your licence at least every 5 years after the issue of the licence, as set out in Part 3.6 and Schedule 5 of the Act. You will receive advance notice of the licence review.

Fees and annual return to be sent to the EPA

For each licence fee period you must pay:

- an administrative fee; and
- a load-based fee (if applicable).

Licence - 11555



The EPA publication "A Guide to Licensing" contains information about how to calculate your licence fees. The licence requires that an Annual Return, comprising a Statement of Compliance and a summary of any monitoring required by the licence (including the recording of complaints), be submitted to the EPA. The Annual Return must be submitted within 60 days after the end of each reporting period. See condition R1 regarding the Annual Return reporting requirements.

Usually the licence fee period is the same as the reporting period.

Transfer of licence

The licence holder can apply to transfer the licence to another person. An application form for this purpose is available from the EPA.

Public register and access to monitoring data

Part 9.5 of the Act requires the EPA to keep a public register of details and decisions of the EPA in relation to, for example:

- licence applications;
- licence conditions and variations;
- statements of compliance;
- load based licensing information; and
- load reduction agreements.

Under s320 of the Act application can be made to the EPA for access to monitoring data which has been submitted to the EPA by licensees.

This licence is issued to:

SELL & PARKER PTY LTD
PO BOX 755
MATRAVILLE NSW 2036

subject to the conditions which follow.

Licence - 11555



1 Administrative Conditions

A1 What the licence authorises and regulates

A1.1 This licence authorises the carrying out of the scheduled activities listed below at the premises specified in A2. The activities are listed according to their scheduled activity classification, fee-based activity classification and the scale of the operation.

Unless otherwise further restricted by a condition of this licence, the scale at which the activity is carried out must not exceed the maximum scale specified in this condition.

Scheduled Activity	Fee Based Activity	Scale
Metallurgical activities	Scrap metal processing	> 100000 - 500000 T annual production capacity

A2 Premises or plant to which this licence applies

A2.1 The licence applies to the following premises:

Premises Details
SELL & PARKER PTY LTD
23-43 AND 45 TATTERSALL ROAD
KINGS PARK
NSW 2148
LOT 5 DP 7086, LOT 2 DP 550522

A3 Information supplied to the EPA

A3.1 Works and activities must be carried out in accordance with the proposal contained in the licence application, except as expressly provided by a condition of this licence.

In this condition the reference to "the licence application" includes a reference to:

- a) the applications for any licences (including former pollution control approvals) which this licence replaces under the Protection of the Environment Operations (Savings and Transitional) Regulation 1998; and
- b) the licence information form provided by the licensee to the EPA to assist the EPA in connection with the issuing of this licence.

2 Discharges to Air and Water and Applications to Land

P1 Location of monitoring/discharge points and areas

Licence - 11555



P1.1 The following points referred to in the table below are identified in this licence for the purposes of monitoring and/or the setting of limits for the emission of pollutants to the air from the point.

EPA identi- fication no.	Type of Monitoring Point	Type of Discharge Point	Location Description	
3	Air discharge and monitoring	Air discharge and monitoring	Hammermill Stack	

P1.2 The following points referred to in the table below are identified in this licence for the purposes of weather and/or noise monitoring and/or setting limits for the emission of noise from the premises.

Noise

EPA identi- fication no.	Type of monitoring point	Location description
1	Noise monitoring	189 Sunnyholt Road, BLACKTOWN NSW 2148 (Lot 23, DP 1063300)
11	Air blast overpressure monitoring	23-43 & 45 Tattersall Road, KINGS PARK NSW 2148
12	Meteorological Station	23-43 & 45 Tattersall Road, KINGS PARK NSW 2148

3 Limit Conditions

L1 Pollution of waters

L1.1 Except as may be expressly provided in any other condition of this licence, the licensee must comply with section 120 of the Protection of the Environment Operations Act 1997.

L2 Concentration limits

- L2.1 For each monitoring/discharge point or utilisation area specified in the table\s below (by a point number), the concentration of a pollutant discharged at that point, or applied to that area, must not exceed the concentration limits specified for that pollutant in the table.
- L2.2 Air Concentration Limits

POINT 3

Pollutant	Units of measure	100 percentile concentration limit	Reference conditions	Oxygen correction	Averaging period
Type 1 and Type 2 substances in aggregate	milligrams per cubic metre	1	Dry 273K, 101.3kPa		1hr or the min. sampling period specified

Licence - 11555



Solid Particles	milligrams per cubic metre	20	Dry, 273K, 101.3kPa	1hr or the min. sampling period
				specified

L3 Waste

L3.1 The licensee must not cause, permit or allow any waste to be received at the premises, except the wastes expressly referred to in the column titled "Waste" and meeting the definition, if any, in the column titled "Description" in the table below.

Any waste received at the premises must only be used for the activities referred to in relation to that waste in the column titled "Activity" in the table below.

Any waste received at the premises is subject to those limits or conditions, if any, referred to in relation to that waste contained in the column titled "Other Limits" in the table below.

This condition does not limit any other conditions in this licence.

Code	Waste	Description	Activity	Other Limits
NA	Scrap metal	N/A	Metallurgical Activities	As outlined in L3.2, L3.3, L3.4 & L3.5 below

- L3.2 A maximum of 90,000 tonnes of Scrap Metal is permitted to be received at the Premises per year on a weekly pro-rata basis until:
 - a) The Hammermill Emission Collection System has been commissioned in accordance with Condition B20 of development consent No. SSD 5041 and approved by the Secretary of the NSW Department of Planning and Environment (or nominee) for operation; and
 - b) A Final Occupation Certificate has been issued for the development approved by development consent No. SSD 5041.
- L3.3 A maximum of 90,000 tonnes of Scrap Metal is permitted to be processed at the Premises per year on a weekly pro-rata basis until:
 - a) The Hammermill Emission Collection System has been commissioned in accordance with Condition B20 of development consent No. SSD 5041 and approved by the Secretary of the NSW Department of Planning and Environment (or nominee) for operation; and
 - b) A Final Occupation Certificate has been issued for the development approved by development consent No. SSD 5041.
- L3.4 Once the Hammermill Emission Collection System has been commissioned and a Final Occupation Certificate issued in accordance with conditions L3.2 and L3.3, a maximum of 350,000 tonnes of scrap metal is permitted to be *received* at the Premises per year.
- L3.5 Once the Hammermill Emission Collection System has been commissioned and a Final Occupation Certificate issued in accordance with conditions L3.2 and L3.3, a maximum of 350,000 tonnes of scrap metal is permitted to be *processed* at the Premises per year.
- L3.6 The Licensee must record the amount of waste (in tonnes) received at the premises on a daily basis.

Licence - 11555



L4 Noise limits

L4.1 Noise generated at the premises that is measured at each noise monitoring point established under this licence must not exceed the noise levels specified in Column 4 of the table below for that point during the corresponding time periods specified in Column 1 when measured using the corresponding measurement parameters listed in Column 2.

POINT 1

Time period	Measurement parameter	Measurement frequency	Noise level dB(A)
Day	LAeq (15 minute)	-	46
Evening	LAeq (15 minute)	-	46
Morning-Shoulder	LAeq (15 minute)	-	46
Morning-Shoulder	Lmax OR LA1,1min	-	58

- L4.2 For the purpose of condition L4.1;
 - Day is defined as the period from 7am to 6pm Monday to Saturday.
 - Evening is defined as the period from 6pm to 10pm Monday to Saturday.
 - Morning Shoulder is defined as the period 6am to 7am Monday to Saturday.
- L4.3 The noise limits set out in condition L4.1 apply under all meteorological conditions except for the following:
 - a) Wind speeds greater than 3 metres/second at 10 metres above ground level.
 - b) Stability category F temperature inversion conditions and wind speeds greater than 2 metres/second at
 - 10 metres above ground level; or
 - c) Stability category G temperature inversion conditions.
- L4.4 For the purposes of condition L4.3:
 - a) Data recorded by a meteorological station installed on the premises must be used to determine meteorological conditions; and
 - b) Temperature inversion conditions (stability category) are to be determined by the sigma-theta method referred to in Part E4 of Appendix E to the NSW Industrial Noise Policy.
- L4.5 To determine compliance:
 - a) With the LAeq(15 minute) noise limits in condition L4.1, the noise measurement equipment at monitoring point 1 must be located:
 - · Approximately on the property boundary, where any dwelling is situated 30 metres or less from the property boundary closest to the premises; or
 - · Within 30 metres of a dwelling façade, but not closer than 3m, where any dwelling on the property is situated more than 30 metres from the property boundary closest to the premises; or, where applicable within approximately 50 metres of the boundary of a National Park or a Nature Reserve.
 - b) With the LA1,1min noise limits in condition L4.1, the noise measurement equipment at the monitoring

Licence - 11555



point 1 must be located within 1 metre of a dwelling façade.

- c) With the noise limits in condition L4.1, the noise measurement equipment at the noise monitoring point/s specified in this licence must be located:
- · At the most affected point at a location where there is no dwelling at the location; or
- · At the most affected point within an area at a location prescribed by conditions L4.5(a) or L4.5(b).
- L4.6 A non-compliance of condition L4.1 will still occur where noise generated from the premises in excess of the appropriate limit is measured:
 - at a location other than an area prescribed by conditions L4.5(a) and L4.5(b); and/or
 - at a point other than the most affected point at a location.
- L4.7 For the purposes of determining the noise generated at the Premises the modification factors in Section 4 of the NSW Industrial Noise Policy must be applied, as appropriate, to the noise levels measured by the noise monitoring equipment.

Note: Noise is 'sound pressure levels' for the purposes of conditions L4.1 to L4.7.

Note: NSW Industrial Noise Policy is the document entitled "New South Wales Industrial Noise Policy published by the Environment Protection Authority in January 2000."

L5 Hours of operation

L5.1 The hours of operation for oxy-acetylene torch cutting must be within the following hours:

Oxy-acetylene torch cutting	Hours of operation
Monday to Saturday	9:00am to 3:00pm
Sunday and Public Holidays	Nil

Note: The EPA will not permit any changes to hours of oxy-acetylene torch cutting unless the Secretary of the NSW Department of Planning and Environment (or nominee) agrees in writing to change the hours of operation specified in development consent No. SSD 5041.

L5.2 The hours of operation for all other activities must be within the following hours:

All other activities	Hours of operation
Monday to Saturday	6:00am - 9:00pm
Sunday and Public Holidays	Nil

L5.3 Condition L5.2 does not apply to the delivery of material outside the hours of operation permitted by condition L5.2, if that delivery is required by police or other authorities for safety reasons. In such circumstances, prior notification must be provided to the EPA and affected residents as soon as possible

Licence - 11555



or within a reasonable period in the case of emergency.

L6 Potentially offensive odour

- L6.1 No condition of this licence identifies a potentially offensive odour for the purposes of section 129 of the Protection of the Environment Operations Act 1997.
- Note: Section 129 of the Protection of the Environment Operations Act 1997, provides that the licensee must not cause or permit the emission of any offensive odour from the premises but provides a defence if the emission is identified in the relevant environment protection licence as a potentially offensive odour and the odour was emitted in accordance with the conditions of a licence directed at minimising odour.

L7 Other limit conditions

Airblast Overpressure

- L7.1 The airblast overpressure level from explosions on the Premises must not exceed 120dB (Lin Peak) when measured at Monitoring Point 11.
- L7.2 The licensee must measure airblast overpressure at the boundary of the premises whilst any activities are being carried out at the premises.
- L7.3 The licensee shall undertake all reasonable and feasible measures necessary to prevent explosions from occurring at the premises.
- L7.4 The licensee must prepare and implement an Air Blast Overpressure Management Plan. The Plan must include, but not be limited to, a description of all reasonable and feasible measures that will be implemented to achieve the noise limits in condition L7.1 such as:
 - All petrol tanks and other dangerous chemical containers removed from scrap metal prior to shredding;
 - Any potentially explosive devices including gas cylinders, not entering the shredder; and
 - All potentially explosive devices, including gas cylinders must be disposed of in an environmentally satisfactory manner.

4 Operating Conditions

O1 Activities must be carried out in a competent manner

O1.1 Licensed activities must be carried out in a competent manner.

This includes:

- a) the processing, handling, movement and storage of materials and substances used to carry out the activity; and
- b) the treatment, storage, processing, reprocessing, transport and disposal of waste generated by the activity.

Licence - 11555



O2 Maintenance of plant and equipment

- O2.1 All plant and equipment installed at the premises or used in connection with the licensed activity:
 - a) must be maintained in a proper and efficient condition; and
 - b) must be operated in a proper and efficient manner.

O3 Dust

- O3.1 All operations and activities occurring at the premises must be carried out in a manner that will minimise emission of dust from the premises.
- O3.2 The licensee must manage stockpiles of scrap metal and processed material to ensure air emissions are minimised.
- O3.3 All areas on the premises must be maintained, at all times, in a condition which effectively minimises the emission of wind-blown or traffic-generated dust.
- O3.4 The licensee must ensure that no material, including sediment or oil, is tracked onto public roads from the premises.
- O3.5 By 30 September 2016, ambient real time PM10 Dust Monitors must be installed and operated in accordance with the information supplied to the EPA in the report by ERM, Waste Metal Recovery, Processing and Recycling Facility 45 and 23-43 Tattersall Road, Kings Park, Blacktown, Air Quality Assessment, Sell & Parker Pty Ltd, September 2015.
- O3.6 The licensee must keep a legible record of when dust generating activities are reduced or ceased as a result of the dust monitoring required by Condition O3.4 including:
 - a) the date and time that dust generating activities were reduced or ceased; and
 - b) what activities were reduced or ceased.
 - These records must be made available to the EPA on request.

O4 Emergency response

O4.1 The licensee must develop, implement, maintain and test a Pollution Incident Response Management Plan (PIRMP) in accordance with the requirements under Part 5.7A of the *Protection of the Environment Operations Act 1997* and its regulations.

Fire Control

- O4.2 There must be no burning or incineration of waste at the premises.
- O4.3 After the Final Occupation Certificate is issued for the development approved by development consent No. SSD 5041, the licensee must ensure that the height of any stockpile of shredder floc does not exceed 4 metres.

Licence - 11555



O5 Processes and management

- O5.1 The licensee must ensure that any waste generated and/or stored at the Premises is assessed and classified in accordance with the EPA's Waste Classification Guidelines as in force from time to time.
- O5.2 The licensee must ensure that waste identified for recycling is stored separately from other waste.
- O5.3 The Licensee must store all chemicals, fuels and oils at the Premises in appropriately bunded areas in accordance with the requirements of all relevant Australian Standards, and/or the EPA's *Storing and Handling Liquids: Environment Protection Participant's Manual 2007*.

O6 Other operating conditions

- O6.1 By 30 September 2016 the hammermill must be serviced by a emission collection system consisting of a wet scrubber and cyclone or other pollution control equipment capable of achieving equivalent emission control performance. The use of alternate control equipment must be approved in writing by the EPA prior to installation.
- O6.2 (a) Oxy-cutting must be undertaken under wet conditions.
 - (b) Within 28 days of the commissioning of the 1400 tonne shear or by 31 January 2017, whichever date occurs first, oxy-cutting must be undertaken by only one oxy-cutter at a time.
- O6.3 Truck unloading of raw materials and output from pre-shredder onto stockpiles must be completed with a water spray suppression control.
- O6.4 After the Final Occupation Certificate is issued for the development approved by development consent No. SSD 5041, by-product stockpiles, including all automotive shredder residue (floc), must be stored in an enclosed structure.
- O6.5 After the Final Occupation Certificate is issued for the development approved by development consent No. SSD 5041, all conveyors and conveyor transfer points must be fully enclosed.
- O6.6 All enclosures required by conditions O6.4 and O6.5 must be designed and operated to minimise the release of fugitive emissions.

5 Monitoring and Recording Conditions

M1 Monitoring records

- M1.1 The results of any monitoring required to be conducted by this licence or a load calculation protocol must be recorded and retained as set out in this condition.
- M1.2 All records required to be kept by this licence must be:
 - a) in a legible form, or in a form that can readily be reduced to a legible form;
 - b) kept for at least 4 years after the monitoring or event to which they relate took place; and
 - c) produced in a legible form to any authorised officer of the EPA who asks to see them.

Environment Protection Authority - NSW Licence version date: 10-Jan-2017

Licence - 11555



- M1.3 The following records must be kept in respect of any samples required to be collected for the purposes of this licence:
 - a) the date(s) on which the sample was taken;
 - b) the time(s) at which the sample was collected;
 - c) the point at which the sample was taken; and
 - d) the name of the person who collected the sample.

M2 Requirement to monitor concentration of pollutants discharged Air Monitoring Requirements

- M2.1 For each monitoring/discharge point or utilisation area specified below (by a point number), the licensee must monitor (by sampling and obtaining results by analysis) the concentration of each pollutant specified in Column 1. The licensee must use the sampling method, units of measure, and sample at the frequency, specified opposite in the other columns:
- M2.2 Air Monitoring Requirements

POINT 3

Pollutant	Units of measure	Frequency	Sampling Method
Dry gas density	kilograms per cubic metre	Yearly	TM-23
Moisture	percent	Yearly	TM-22
Molecular weight of stack gases	grams per gram mole	Yearly	TM-23
Solid Particles	milligrams per cubic metre	Yearly	TM-15
Temperature	Celsius	Yearly	TM-2
Type 1 substance	milligrams per cubic metre	Yearly	TM-12
Type 2 substance	milligrams per cubic metre	Yearly	TM-13
Velocity	metres per second	Yearly	TM-2
Volumetric flowrate	cubic metres per second	Yearly	TM-2

- M2.3 The monitoring required by condition M2.2 must commence post commissioning of the Hammermill Emission Collection System.
- M2.4 The selection of sampling positions for the above air monitoring condition must be selected in accordance with sampling method TM1.

M3 Testing methods - concentration limits Air Emissions

Licence - 11555



- M3.1 Monitoring for the concentration of a pollutant emitted to the air required to be conducted by this licence must be done in accordance with:
 - a) any methodology which is required by or under the Act to be used for the testing of the concentration of the pollutant; or
 - b) if no such requirement is imposed by or under the Act, any methodology which a condition of this licence requires to be used for that testing; or
 - c) if no such requirement is imposed by or under the Act or by a condition of this licence, any methodology approved in writing by the EPA for the purposes of that testing prior to the testing taking place.

Note: The *Protection of the Environment Operations (Clean Air) Regulation 2010* requires testing for certain purposes to be conducted in accordance with test methods contained in the publication "Approved Methods for the Sampling and Analysis of Air Pollutants in NSW".

M4 Weather monitoring

M4.1 At the point(s) identified below, the licensee must monitor (by sampling and obtaining results by analysis) the parameters specified in Column 1 of the table below, using the corresponding sampling method, units of measure, averaging period and sampling frequency, specified opposite in the Columns 2, 3, 4 and 5 respectively.

POINT 12

Parameter	Sampling method	Units of measure	Averaging period	Frequency
Siting	AM-1	-	-	-
Sigma theta	AM-2 & AM-4	Degrees	10 minutes	Continuous
Temperature at 2 metres	AM-4	Kelvin	10 minutes	Continuous
Temperature at 10 metres	AM-4	Kelvin	10 minutes	Continuous
Total Solar Radiation	AM-4	Watts per square metre	10 minutes	Continuous
Wind Direction at 10 metres	AM-2 & AM-4	Degrees	10 minutes	Continuous
Wind Speed at 10 metres	AM-2 & AM-4	metres per second	10 minutes	Continuous
Rainfall	AM-4	millimetres per hour	1 hour	Continuous

- M4.2 The meteorological weather station must be maintained so as to be capable of continuously monitoring the parameters specified in Condition M4.1.
- M4.3 Monitoring of all parameters listed in Column 1 of the table in condition M4.1 must commence by 30 September 2016.

Licence - 11555



M5 Recording of pollution complaints

- M5.1 The licensee must keep a legible record of all complaints made to the licensee or any employee or agent of the licensee in relation to pollution arising from any activity to which this licence applies.
- M5.2 The record must include details of the following:
 - a) the date and time of the complaint;
 - b) the method by which the complaint was made;
 - c) any personal details of the complainant which were provided by the complainant or, if no such details were provided, a note to that effect;
 - d) the nature of the complaint;
 - e) the action taken by the licensee in relation to the complaint, including any follow-up contact with the complainant; and
 - f) if no action was taken by the licensee, the reasons why no action was taken.
- M5.3 The record of a complaint must be kept for at least 4 years after the complaint was made.
- M5.4 The record must be produced to any authorised officer of the EPA who asks to see them.

M6 Telephone complaints line

- M6.1 The licensee must operate during its operating hours a telephone complaints line for the purpose of receiving any complaints from members of the public in relation to activities conducted at the premises or by the vehicle or mobile plant, unless otherwise specified in the licence.
- M6.2 The licensee must notify the public of the complaints line telephone number and the fact that it is a complaints line so that the impacted community knows how to make a complaint.

M7 Other monitoring and recording conditions

Airblast overpressure

- M7.1 An airblast overpressure monitor must be operated continuously whilst any activities are being carried out at the premises to measure and electronically record airblast overpressure levels.
- M7.2 Instrumentation used to measure and record the airblast overpressure must meet the requirement of Australian Standard AS 2187.2-2006.
- M7.3 Explosions resulting in an airblast overpressure reading exceeding 120dB (Linear Peak) must be recorded and reported to the EPA's Environment Line within 24 hours of the explosion. The written record and report of the explosion must include:
 - a) the time and date of the explosion; and
 - b) the airblast overpressure for the explosion.

Licence - 11555



6 Reporting Conditions

R1 Annual return documents

- R1.1 The licensee must complete and supply to the EPA an Annual Return in the approved form comprising:
 - 1. a Statement of Compliance,
 - 2. a Monitoring and Complaints Summary,
 - 3. a Statement of Compliance Licence Conditions.
 - 4. a Statement of Compliance Load based Fee,
 - 5. a Statement of Compliance Requirement to Prepare Pollution Incident Response Management Plan,
 - 6. a Statement of Compliance Requirement to Publish Pollution Monitoring Data; and
 - 7. a Statement of Compliance Environmental Management Systems and Practices.

At the end of each reporting period, the EPA will provide to the licensee a copy of the form that must be completed and returned to the EPA.

- R1.2 An Annual Return must be prepared in respect of each reporting period, except as provided below.
- R1.3 Where this licence is transferred from the licensee to a new licensee:
 - a) the transferring licensee must prepare an Annual Return for the period commencing on the first day of the reporting period and ending on the date the application for the transfer of the licence to the new licensee is granted; and
 - b) the new licensee must prepare an Annual Return for the period commencing on the date the application for the transfer of the licence is granted and ending on the last day of the reporting period.
- R1.4 Where this licence is surrendered by the licensee or revoked by the EPA or Minister, the licensee must prepare an Annual Return in respect of the period commencing on the first day of the reporting period and ending on:
 - a) in relation to the surrender of a licence the date when notice in writing of approval of the surrender is given; or
 - b) in relation to the revocation of the licence the date from which notice revoking the licence operates.
- R1.5 The Annual Return for the reporting period must be supplied to the EPA via eConnect *EPA* or by registered post not later than 60 days after the end of each reporting period or in the case of a transferring licence not later than 60 days after the date the transfer was granted (the 'due date').
- R1.6 The licensee must retain a copy of the Annual Return supplied to the EPA for a period of at least 4 years after the Annual Return was due to be supplied to the EPA.
- R1.7 Within the Annual Return, the Statements of Compliance must be certified and the Monitoring and Complaints Summary must be signed by:
 - a) the licence holder; or
 - b) by a person approved in writing by the EPA to sign on behalf of the licence holder.
- Note: The term "reporting period" is defined in the dictionary at the end of this licence. Do not complete the Annual Return until after the end of the reporting period.
- Note: An application to transfer a licence must be made in the approved form for this purpose.

Licence - 11555



R2 Notification of environmental harm

- R2.1 Notifications must be made by telephoning the Environment Line service on 131 555.
- R2.2 The licensee must provide written details of the notification to the EPA within 7 days of the date on which the incident occurred.
- Note: The licensee or its employees must notify all relevant authorities of incidents causing or threatening material harm to the environment immediately after the person becomes aware of the incident in accordance with the requirements of Part 5.7 of the Act.

R3 Written report

- R3.1 Where an authorised officer of the EPA suspects on reasonable grounds that:
 - a) where this licence applies to premises, an event has occurred at the premises; or
 - b) where this licence applies to vehicles or mobile plant, an event has occurred in connection with the carrying out of the activities authorised by this licence,
 - and the event has caused, is causing or is likely to cause material harm to the environment (whether the harm occurs on or off premises to which the licence applies), the authorised officer may request a written report of the event.
- R3.2 The licensee must make all reasonable inquiries in relation to the event and supply the report to the EPA within such time as may be specified in the request.
- R3.3 The request may require a report which includes any or all of the following information:
 - a) the cause, time and duration of the event;
 - b) the type, volume and concentration of every pollutant discharged as a result of the event;
 - c) the name, address and business hours telephone number of employees or agents of the licensee, or a specified class of them, who witnessed the event;
 - d) the name, address and business hours telephone number of every other person (of whom the licensee is aware) who witnessed the event, unless the licensee has been unable to obtain that information after making reasonable effort;
 - e) action taken by the licensee in relation to the event, including any follow-up contact with any complainants;
 - f) details of any measure taken or proposed to be taken to prevent or mitigate against a recurrence of such an event; and
 - g) any other relevant matters.
- R3.4 The EPA may make a written request for further details in relation to any of the above matters if it is not satisfied with the report provided by the licensee. The licensee must provide such further details to the EPA within the time specified in the request.

R4 Other reporting conditions

R4.1 The licensee must complete and submit to the EPA an Annual Waste Summary Report each financial year commencing in 2016/17, comprising the following information:

Licence - 11555



- 1. Amount of waste received and removed from the Premises (in tonnes);
- 2. Waste stream (Municipal, Commercial and Industrial, Construction and Demolition or Other) and waste type (Refer to Table 3.1 of the NSW EPA's Waste Levy Guidelines); and
- 3. Amount of waste processed to a Resource Recovery Order ("RRO"), if applicable.
- R4.2 The Annual Waste Summary Report must be submitted to the EPA via the Waste and Resource Reporting Portal (WARRP) within 60 days of the end of the financial year.

7 General Conditions

G1 Copy of licence kept at the premises or plant

- G1.1 A copy of this licence must be kept at the premises to which the licence applies.
- G1.2 The licence must be produced to any authorised officer of the EPA who asks to see it.
- G1.3 The licence must be available for inspection by any employee or agent of the licensee working at the premises.

8 Special Conditions

E1 Air Emissions Commissioning Reports

Hammermill Emissions Collection System post commissioning assessment and report

- E1.1 By 30 September 2016, the licensee must commission the emissions collection system (ECS) for the hammermill.
- E1.2 The licensee must verify the air emissions predicted by the ERM Air Quality Assessment report dated September 2015 (the September 2015 ERM Report) from the hammermill. This verification must include:
 - a) Post commissioning sampling of all pollutants from the hammermill assessed in the September 2015 ERM Report. Sampling must be undertaken by suitably qualified personnel.
 - b) Estimate of operating capacity and process rate of the activity at the time of sampling and an explanation of how the estimate was arrived at.
 - c) Sampling of emissions from the hammermill must be undertaken in accordance with the requirements specified in the Approved Methods for Sampling and Analysis of Air Pollutants in NSW or, where no suitable method is prescribed in the Approved Methods for Sampling and Analysis of Air Pollutants in NSW, a method approved in writing by the EPA.

Licence - 11555



- d) Results from post commissioning sampling must be compared with the modelled emissions in the September 2015 ERM Report and demonstrate compliance with the ground level criteria in the Approved Methods for the Modelling and Assessment of Air Pollutants in NSW and ground level criteria adopted in the September 2015 ERM Report.
- e) Identify and implement any changes to the hammermill ECS necessary to achieve environmental air quality performance commensurate with that set out in the September 2015 ERM Report.
- E1.3 By no later than 6 months from the date of the issuing of the Final Occupation Certificate, the licensee must submit to the EPA a Commissioning Report for the verification of air emissions from the hammermill. The Commissioning Report must comprehensively address all requirements listed in Condition E1.1 and E1.2.

Oxy-Cutting post commissioning assessment and report

- E1.4 By no later than 6 months from the date of the issuing of the Final Occupation Certificate, the licensee must verify the air emissions predicted by the September 2015 ERM Report from the oxy-cutting activities.
- E1.5 The verification required by condition E1.4 must include:
 - a) Post commissioning sampling of all pollutants from the oxy-cutting activities assessed in the September 2015 ERM Report. Sampling must be undertaken by suitably qualified personnel.
 - b) Record of the oxy-cutting activities being undertaken at the time of sampling.
 - c) The sampling method used for emissions from oxy-cutting must be clearly described and justified, and the analytical method referenced.
 - d) Results from sampling must be compared with the modelled emissions in the September 2015 ERM Report and demonstrate compliance with the ground level criteria in the Approved Methods for the Modelling and Assessment of Air Pollutants in NSW.
 - e) Identify and implement any changes to the oxy-cutting activities necessary to achieve environmental air quality performance commensurate with that set out in the September 2015 ERM Report.
- E1.6 By no later than 6 months from the date of the issuing of the Final Occupation Certificate, the licensee must submit a Commissioning Report to the EPA that comprehensively addresses all requirements listed in Condition E1.4 and E1.5.

E2 Post Commissioning Noise Validation Report

E2.1 After the Final Occupation Certificate is issued for the development approved by development consent No. SSD 5041, the licensee must engage a suitably qualified and experienced expert to prepare a post commissioning noise validation report in accordance with Condition L4.5. The report must include an attended noise monitoring assessment carried out for three consecutive operating days, at monitoring point 1 listed in Condition L4.1. The assessment must be carried out during each day, evening and morning shoulder period as defined in Condition L4.2 for a minimum of:

Licence - 11555



- 1.5 hours during the day;
- · 30 minutes during the evening; and
- 1 hour during the morning shoulder.
- E2.2 The post commissioning noise validation report must be prepared by a suitably qualified and experienced acoustical consultant and include:
 - a) an assessment of compliance with noise limits presented in Condition L4.1; and
 - b) an outline of any management actions taken within the monitoring period to address any exceedences of the limits contained in Condition L4.1.
- E2.3 The post commissioning noise validation report must be submitted to the EPA within 3 months of the Final Occupation Certificate being issued for the development approved by development consent No. SSD 5041.

Environment Protection Authority - NSW Licence version date: 10-Jan-2017

Licence - 11555



Dictionary

General Dictionary

3DGM [in relation
to a concentration
limit1

Means the three day geometric mean, which is calculated by multiplying the results of the analysis of three samples collected on consecutive days and then taking the cubed root of that amount. Where one or more of the samples is zero or below the detection limit for the analysis, then 1 or the detection limit respectively should be used in place of those samples

Act Means the Protection of the Environment Operations Act 1997

activityMeans a scheduled or non-scheduled activity within the meaning of the Protection of the Environment

Operations Act 1997

actual load Has the same meaning as in the Protection of the Environment Operations (General) Regulation 2009

AM Together with a number, means an ambient air monitoring method of that number prescribed by the

Approved Methods for the Sampling and Analysis of Air Pollutants in New South Wales.

AMG Australian Map Grid

anniversary date The anniversary date is the anniversary each year of the date of issue of the licence. In the case of a

licence continued in force by the Protection of the Environment Operations Act 1997, the date of issue of the licence is the first anniversary of the date of issue or last renewal of the licence following the

commencement of the Act.

annual return Is defined in R1.1

Approved Methods Publication

Has the same meaning as in the Protection of the Environment Operations (General) Regulation 2009

assessable pollutants

Has the same meaning as in the Protection of the Environment Operations (General) Regulation 2009

BOD Means biochemical oxygen demand

CEM Together with a number, means a continuous emission monitoring method of that number prescribed by

the Approved Methods for the Sampling and Analysis of Air Pollutants in New South Wales.

COD Means chemical oxygen demand

composite sample Unless otherwise specifically approved in writing by the EPA, a sample consisting of 24 individual samples

collected at hourly intervals and each having an equivalent volume.

cond. Means conductivity

environment Has the same meaning as in the Protection of the Environment Operations Act 1997

environment protection legislation

Has the same meaning as in the Protection of the Environment Administration Act 1991

EPA Means Environment Protection Authority of New South Wales.

fee-based activity classification

Means the numbered short descriptions in Schedule 1 of the Protection of the Environment Operations (General) Regulation 2009.

general solid waste (non-putrescible)

Has the same meaning as in Part 3 of Schedule 1 of the Protection of the Environment Operations Act 1997

Licence - 11555



flow weighted composite sample Means a sample whose composites are sized in proportion to the flow at each composites time of collection

general solid waste Has the same meaning as in Part 3 of Schedule 1 of the Protection of the Environmen t Operations Act (putrescible)

grab sample Means a single sample taken at a point at a single time

hazardous waste Has the same meaning as in Part 3 of Schedule 1 of the Protection of the Environment Operations Act

1997

licensee Means the licence holder described at the front of this licence

load calculation protocol

Has the same meaning as in the Protection of the Environment Operations (General) Regulation 2009

local authority Has the same meaning as in the Protection of the Environment Operations Act 1997

material harm Has the same meaning as in section 147 Protection of the Environment Operations Act 1997

MBAS Means methylene blue active substances

Minister Means the Minister administering the Protection of the Environment Operations Act 1997

mobile plant Has the same meaning as in Part 3 of Schedule 1 of the Protection of the Environment Operations Act

1997

motor vehicle Has the same meaning as in the Protection of the Environment Operations Act 1997

O&G Means oil and grease

percentile [in relation to a concentration limit of a sample]

Means that percentage [eg.50%] of the number of samples taken that must meet the concentration limit specified in the licence for that pollutant over a specified period of time. In this licence, the specified period of time is the Reporting Period unless otherwise stated in this licence.

plant Includes all plant within the meaning of the Protection of the Environment Operations Act 1997 as well as

motor vehicles.

pollution of waters [or water pollution]

reporting period

restricted solid

Has the same meaning as in the Protection of the Environment Operations Act 1997

premises Means the premises described in condition A2.1

Has the same meaning as in the Protection of the Environment Operations Act 1997 public authority

regional office Means the relevant EPA office referred to in the Contacting the EPA document accompanying this licence

For the purposes of this licence, the reporting period means the period of 12 months after the issue of the licence, and each subsequent period of 12 months. In the case of a licence continued in force by the Protection of the Environment Operations Act 1997, the date of issue of the licence is the first anniversary

Has the same meaning as in Part 3 of Schedule 1 of the Protection of the Environment Operations Act

of the date of issue or last renewal of the licence following the commencement of the Act.

waste

scheduled activity Means an activity listed in Schedule 1 of the Protection of the Environment Operations Act 1997

Has the same meaning as in Part 3 of Schedule 1 of the Protection of the Environment Operations Act special waste

1997

TM Together with a number, means a test method of that number prescribed by the Approved Methods for the

Sampling and Analysis of Air Pollutants in New South Wales.

Licence - 11555



TSP Means total suspended particles

TSS Means total suspended solids

Type 1 substance

Means the elements antimony, arsenic, cadmium, lead or mercury or any compound containing one or more of those elements.

more of those elements

Type 2 substance Means the elements beryllium, chromium, cobalt, manganese, nickel, selenium, tin or vanadium or any

compound containing one or more of those elements

utilisation area Means any area shown as a utilisation area on a map submitted with the application for this licence

waste Has the same meaning as in the Protection of the Environment Operations Act 1997

waste type Means liquid, restricted solid waste, general solid waste (putrescible), general solid waste (non-

putrescible), special waste or hazardous waste

Ms Juanita Croft

Environment Protection Authority

(By Delegation)

Date of this edition: 16-April-2002

End Notes

- 1 Licence varied by Admin corrections to archived record, issued on 10-Dec-2002, which came into effect on 10-Dec-2002.
- 2 Licence varied by notice 1080373, issued on 22-Nov-2007, which came into effect on 22-Nov-2007.
- 3 Licence varied by notice 1110271, issued on 18-Feb-2010, which came into effect on 18-Feb-2010.
- 4 Licence varied by notice 1113375, issued on 21-Apr-2010, which came into effect on 21-Apr-2010.
- 5 Licence varied by notice 1117853, issued on 10-Feb-2011, which came into effect on 10-Feb-2011.
- 6 Licence varied by notice 1536305 issued on 19-Apr-2016
- 7 Licence varied by notice 1547799 issued on 10-Jan-2017

APPENDIX H SITE IMAGE – LANDSCAPE ARCHITECTS LETTER



October 3, 2017

Re: Kings Park Metal Recycling Facility, 23-43 & 45 Tattersall Road, Kings Park

SSD 5041 B39 Landscape Management Plan

To Whom it may concern,

This report is intended to accompany the landscape drawings listed below

Document	Issue
000 Landscape Coversheet	I
101 Landscape Plan	J
401 Landscape Plan	G
402 Landscape Plan	- 1
403 Landscape Plan	G
404 Landscape Plan	G
501 Landscape Details	1

The following is a summary of how the proposed landscaping at Kings Park Metal Recycling Facility, 23-43 & 45 Tattersall Road, Kings Park fulfils conditions B39, a, b c & d of Development consent SSD_5041 dated 12th November 2015.

a) be prepared by a suitably qualified and experienced person(s);

The plans have been prepared by a Landscape Architect with a Bachelor of landscape architecture and have been supervised by a registered landscape architect and member of AlLA.

 detail the landscaping measures including vegetation that would be implemented to minimise the visual impact of the Development, particularly from adjoining premises and public vantage points;

Northern Boundary

The Northern Boundary fronts Tattersall Road and is the main public vantage point

On the 45 Tattersall Road site, the Northern boundary consists of existing vegetation of trees and shrubs to be retained. The existing northern acoustic fence and dust screen minimises the visual impact of the Development from the public on Tattersall Road. The existing dust screens will be replaced.

The vegetation on 45 Tattersall Road is separated from the business operations by the acoustic wall and dust screen which will protect these mature trees during construction.

The proposed works on this portion of the northern boundary will have a minimal impact. The works will include

- Removal of privet
- General weeding and planting of infill trees with Eucalypt Species

The northern boundary of 23-43 Tattersall Road consists of a number of mature trees and turf. It is proposed that these will be interplanted. Towards the boundary of number 43 some trees are required to be removed to enable the operation of noise and dust monitoring equipment and fire services infrastructure. These trees are being replaced in other areas along this boundary.

Western Boundary

The S96 has approved the relocation of an acoustic fence on the western boundary. This will result in the removal of trees along the western boundary. This new fence is 8m high and will be constructed from colourbond which will considerably reduce the visual impact of the Development from the neighbouring business when compared with the current circumstances. The western neighbour is highly supportive of the installation of this fence.

The southern part of the western boundary consists of an existing row of regularly spaced mature Casuarina trees which provide effective screening. Infill planting of the same species is proposed along this boundary where there are currently gaps.

Southern Boundary

The southern boundary of 45 Tattersall Road is adjacent to Breakfast Creek. Breakfast Creek runs in the form of a sandstone culvert planted with aquatic species. Between the creek and the current facility is a thick screen of bamboo. The bamboo provides a successful screening from neighbouring properties to the south and will not be affected by proposed works.

The southern boundary of 23-43 Tattersall Road currently consists of existing mature species and shrubs which will be retained inside the proposed colourbond and electric fences.

Council installed tall growing Eucalyptus trees along the site Breakfast Creek Southern boundary as part of the Creek maintenance works and these will also provide visual screening to the southern site neighbours.

Eastern Boundary

Large trees can not be grown down this eastern boundary due to the easement access requirement to the electrical substation. However it is proposed to plant fast growing bamboo that is estimated to reach a height of 12-15m (the acoustic fence is approved for 8m) to limit the visual impact of the operational side of the site from neighbours.

 describe the measures to be implemented to protect and retain the mature trees along the northern boundary of Tattersall Road;

The measures to be implemented to protect and retain the mature trees along the northern boundary of this part of the site are

- There are no proposed building works along the front of the northern boundary of Tattersall Road
- The landscaping works along the northern boundary only include minimal
 - Removal and replacement of Privet trees and
 - Removal of trees required for the installation of the noise and dust monitoring equipment and
 - Interplanting of new trees to replace the removed trees
- Regular maintenance will ensure that these mature trees are maintained
- d) Include measures for monitoring and maintenance of revegetated areas.
 A proposed maintenance schedule has been provided on drawing 501.

If you require any further information please be in touch.

Kind regards, Site Image (NSW) Pty Ltd

Nick Metcalf

BLArch Dip Hort AILA

Director

APPENDIX I SITE IMAGE – LANDSCAPE PLANS

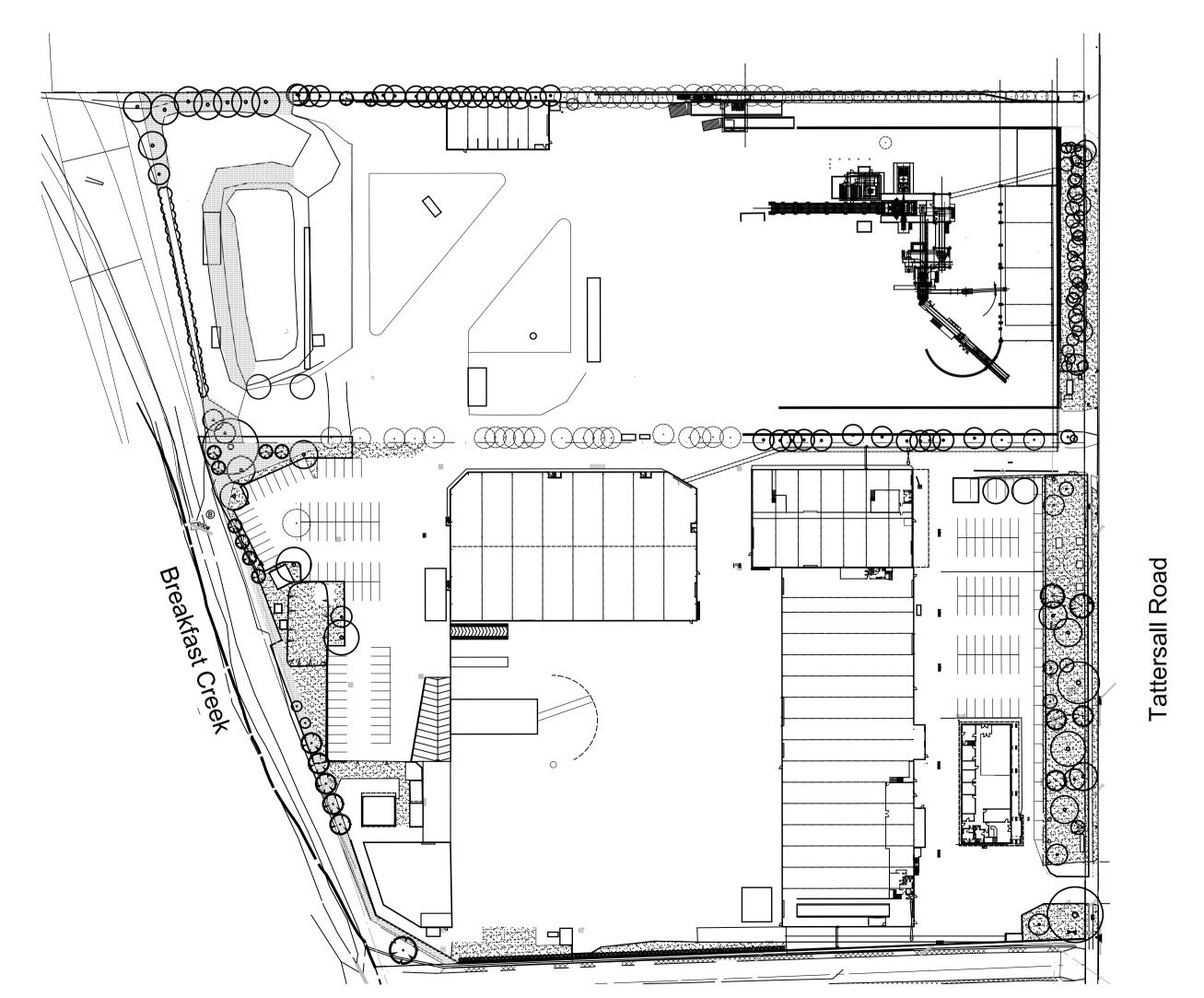
PROPOSED ALTERATIONS TO EXISTING RECYCLING CENTRE

23-43 & 45 TATTERSAL RD, KINGS PARK

LANDSCAPE

DRAWINGS

DWG NO.	DRAWING TITLE	SCALE
000	COVERSHEET	N/A
101	LANDSCAPE MASTERPLAN	1:500
401	LANDSCAPE PLAN	1:250
402	LANDSCAPE PLAN	1:250
403	LANDSCAPE PLAN	1:250
404	LANDSCAPE PLAN	1:250
501	LANDSCAPE DETAILS	AS SHOWN

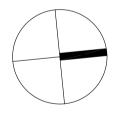


© 2016 Site Image (NSW) Pty Ltd ABN 44 801 262 380 as agent for Site Image NSW Partnership. All rights reserved. This drawing is copyright and shall not be reproduced or copied in any form or by any means (graphic, electronic or mechanical including photocopy) without the written permission of Site Image (NSW) Pty Ltd Any license, expressed or implied, to use this document for any purpose what so ever is restricted to the terms of the written agreement between Site Image (NSW) Pty Ltd and the instructing

The contractor shall check and verify all work on site (including work by others) before commencing the landscape installation. Any discrepancies are to be reported to the Project Manager or Landscape Architect prior to commencing work. Do not scale this drawing. Any required dimensions not shown shall be referred to the Landscape Architect for confirmation.

LEC Amendments JD NM 22.09.2017 Revised carpark NM 15.08.2017 Revised for Fire Services NM 10.11.2016 Updated boundaryplanting JD NM 18.10.2016 Revised Planting Construction certificate SM NM 04.10.2016 Construction certificate NM 23.03.2016 General Revisions A For Comment Issue Revision Description

LEGEND



Sell and Parker Pty Ltd

Proposed Alterations to **Existing Recycling Center** 23 & 45 Tattersal Rd, Kings Park

Level 1, 3-5 Baptist Street Redfern NSW 2016 Australia Tel: (61 2) 8332 5600 Fax: (61 2) 9698 2877

www.siteimage.com.au Site Image (NSW) Pty Ltd ABN 44 801 262 380

000 I

SITE IMAGE

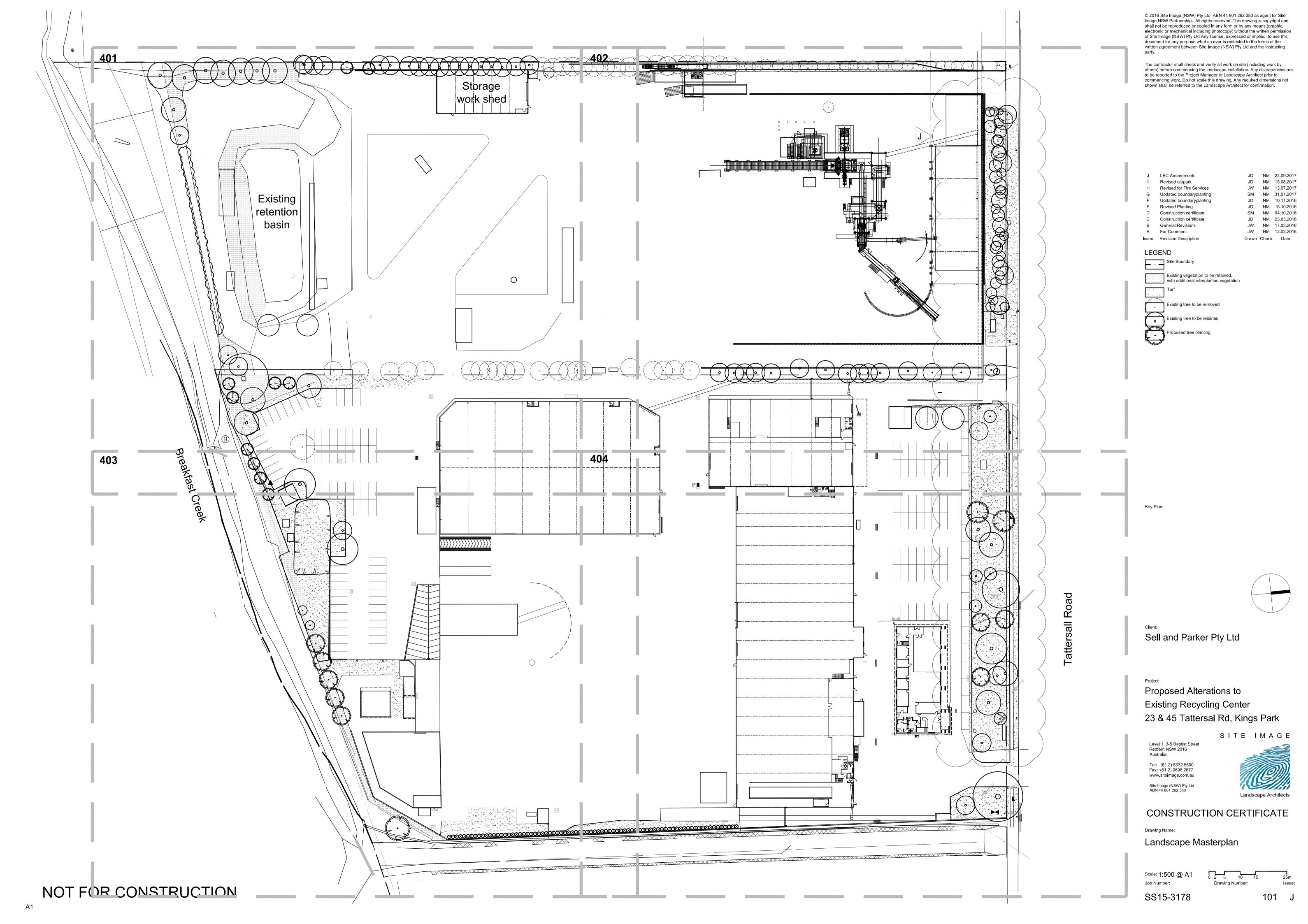
CONSTRUCTION CERTIFICATE

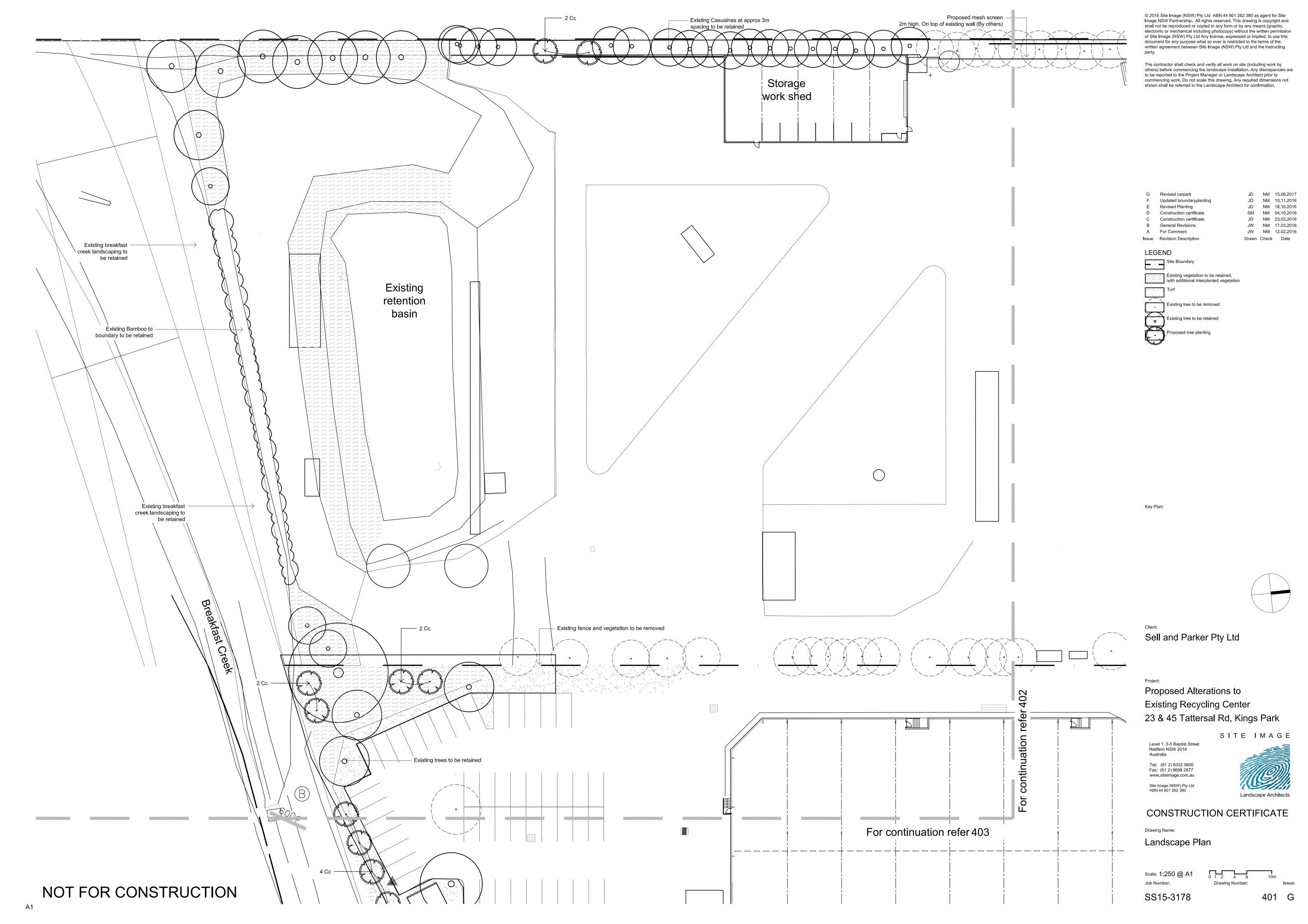
Drawing Name:

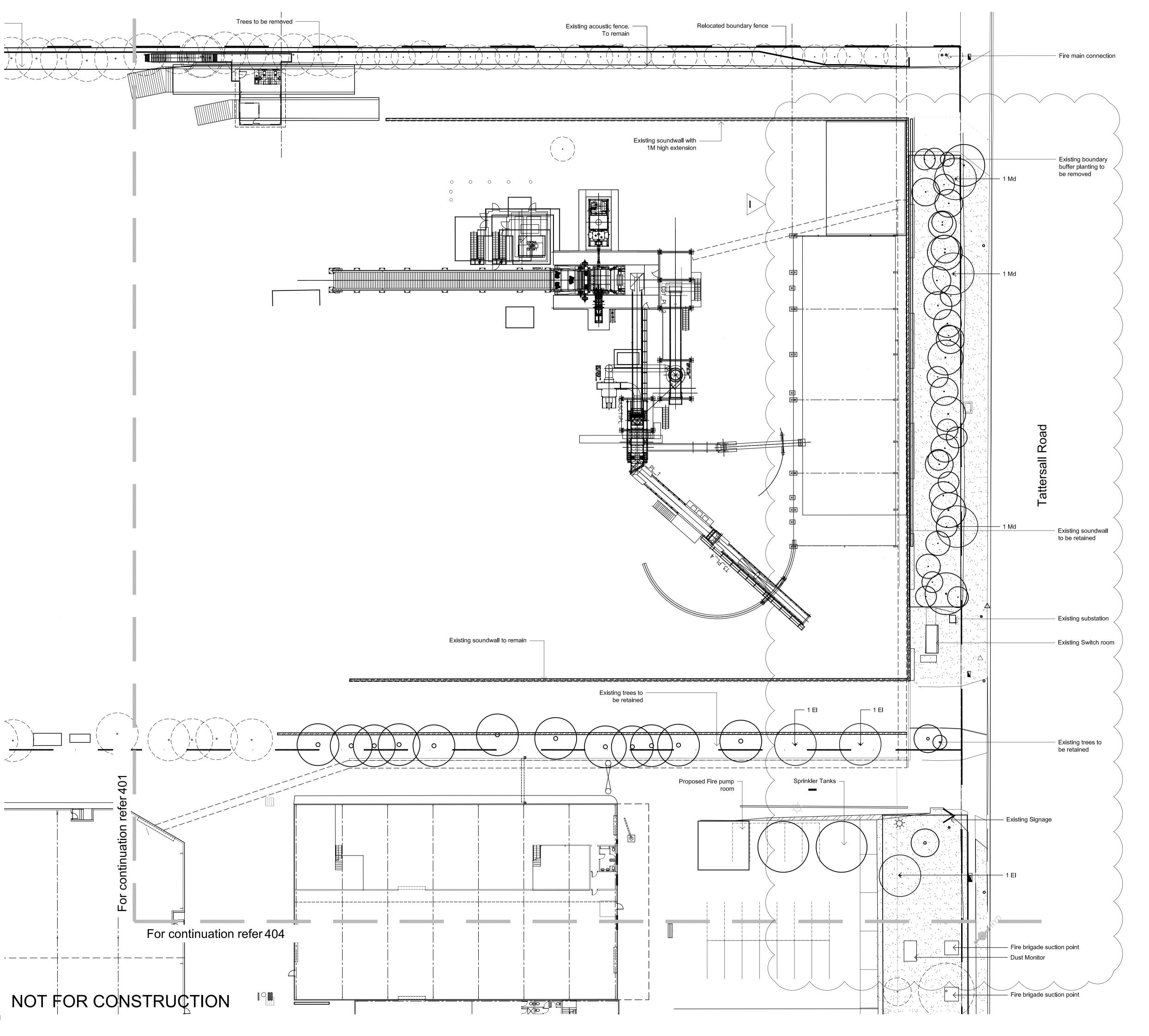
Coversheet

Job Number:

SS15-3178







© 2016 Site Image (NSW) Pty Ltd ABN 44 801 262 380 as agent for Site Image NSW Partnership. All rights reserved. This drawing is copyright and shall not be reproduced or copied in any form or by any means (graphic, electronic or mechanical including photocopy) without the written permission of Site Image (NSW) Pty Ltd Any license, expressed or implied, to use this document for any purpose what so ever is restricted to the terms of the written agreement between Site Image (NSW) Pty Ltd and the instructing

The contractor shall check and verify all work on site (including work by others) before commencing the landscape installation. Any discrepancies are to be reported to the Project Manager or Landscape Architect prior to commencing work. Do not scale this drawing. Any required dimensions not shown shall be referred to the Landscape Architect for confirmation.

JD NM 22.09.2017 LEC Amendments Revised for Fire Services JW NM 13.07.2017 Updated boundaryplanting SM NM 31.01.2017 JD NM 10.11.2016 Updated boundaryplanting JD NM 18.10.2016 Revised Planting SM NM 04.10.2016 Construction certificate Construction certificate JD NM 23.03.2016 JW NM 17.03.2016 General Revisions JW NM 12.02.2016 A For Comment Issue Revision Description Drawn Check Date

LEGEND

Existing vegetation to be retained, with additional interplanted vegetation

Existing tree to be removed

Existing tree to be retained

roposed tree planting



Sell and Parker Pty Ltd

Proposed Alterations to **Existing Recycling Center** 23 & 45 Tattersal Rd, Kings Park

Level 1, 3-5 Baptist Street Redfern NSW 2016 Australia

Tel: (61 2) 8332 5600 Fax: (61 2) 9698 2877 www.siteimage.com.au

Site Image (NSW) Pty Ltd ABN 44 801 262 380

SITE IMAGE

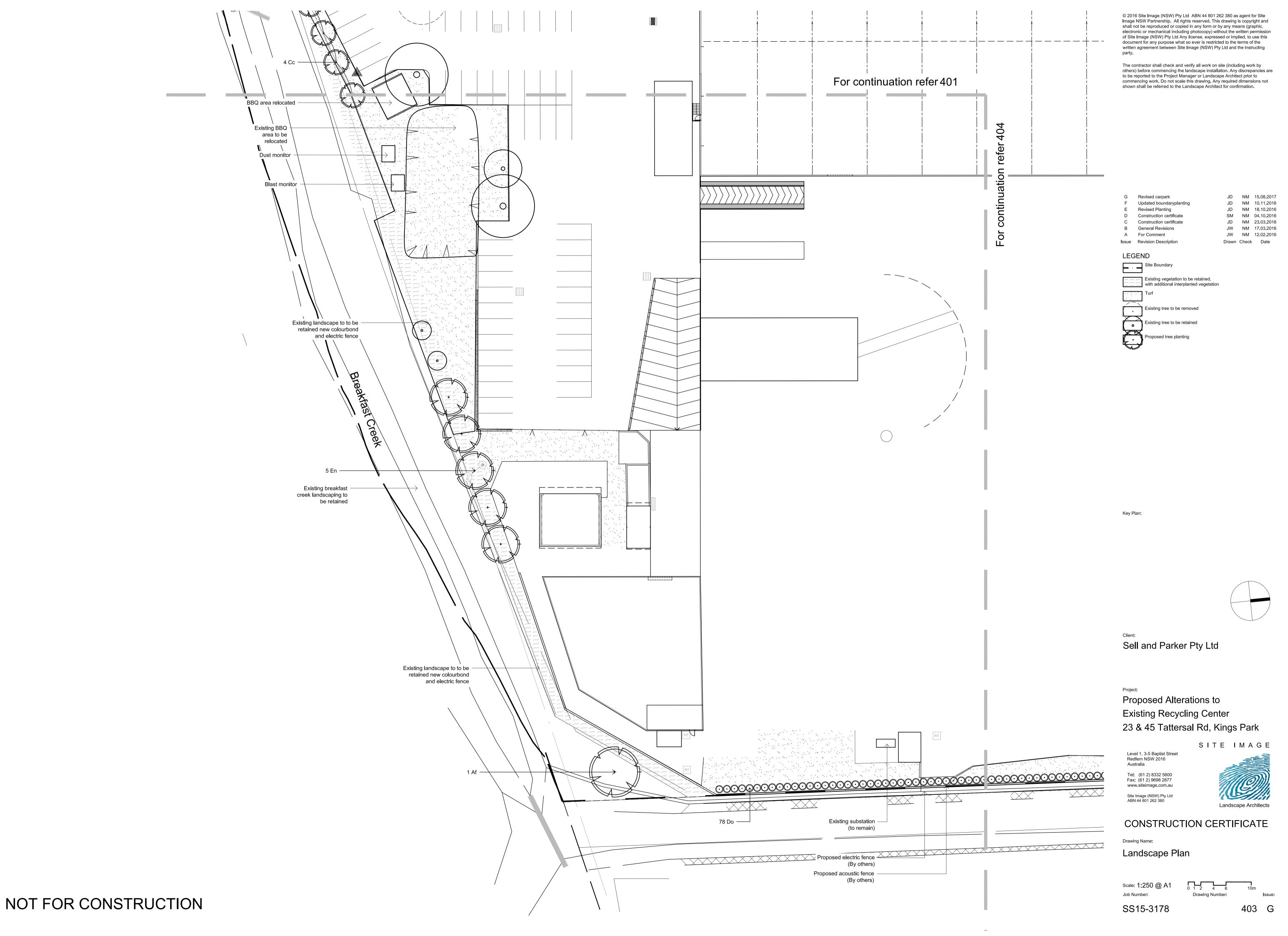
CONSTRUCTION CERTIFICATE

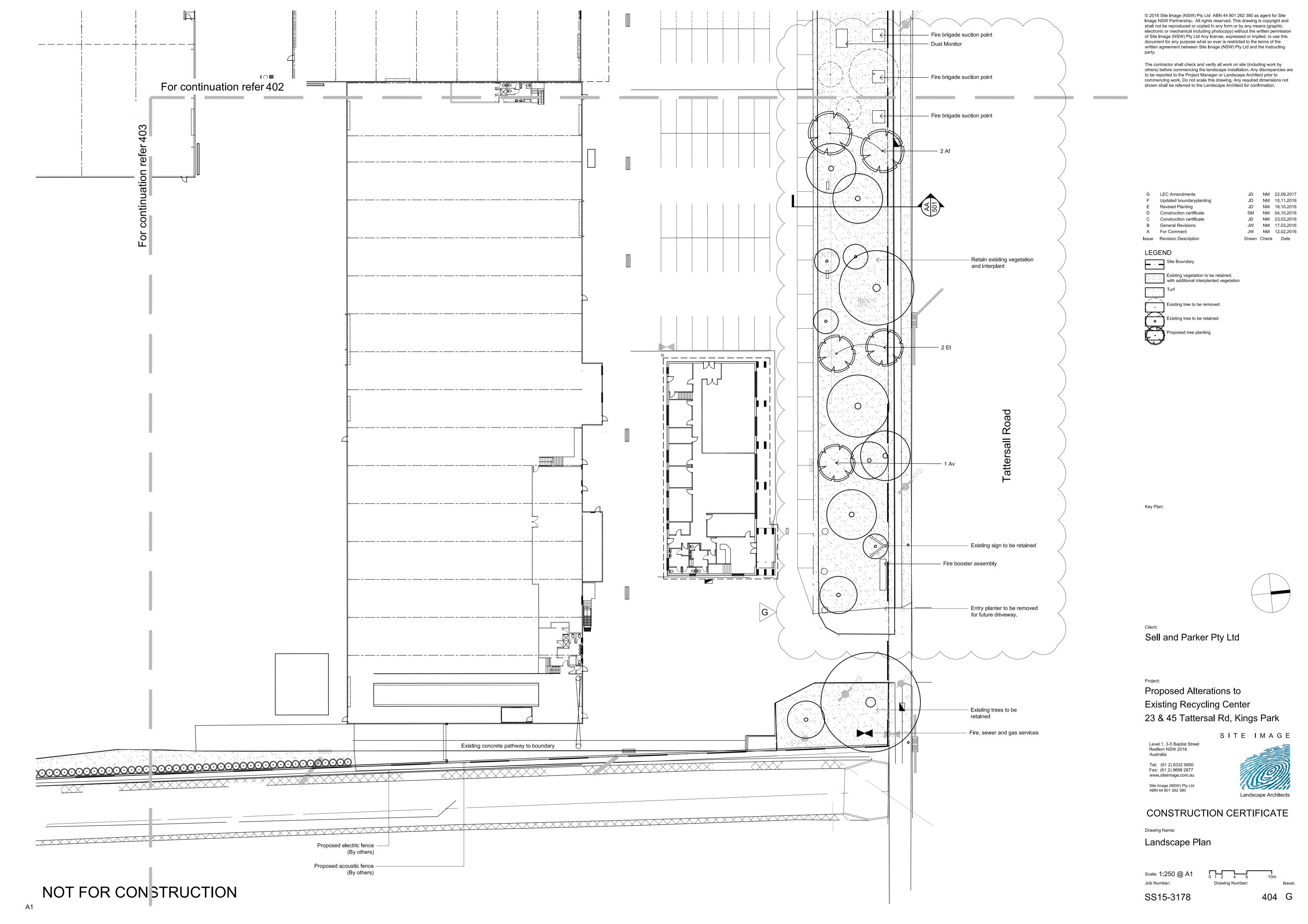
Drawing Name:

Landscape Plan

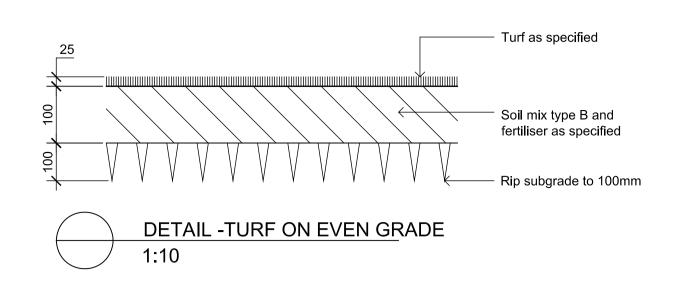
402 l

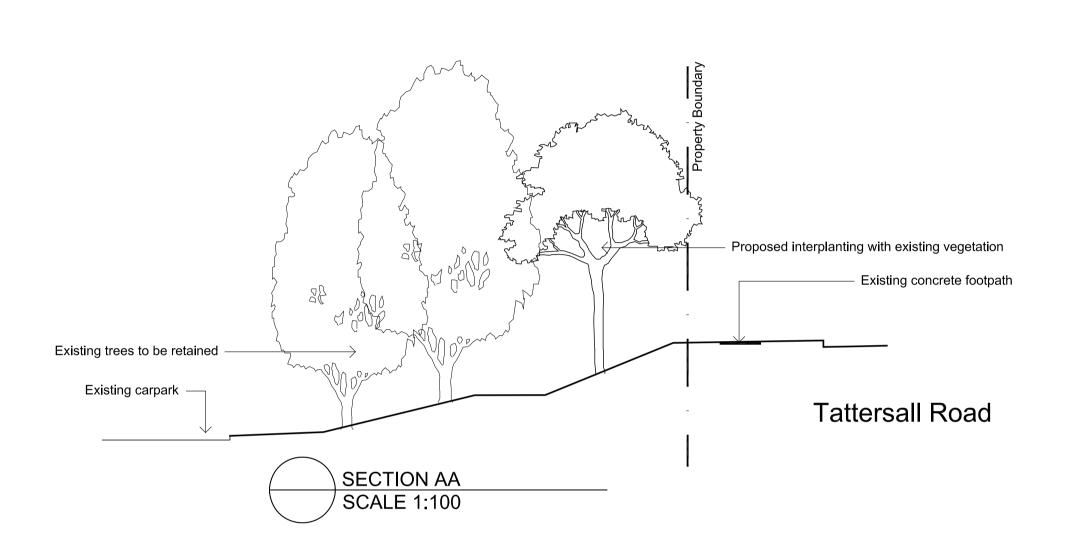
SS15-3178

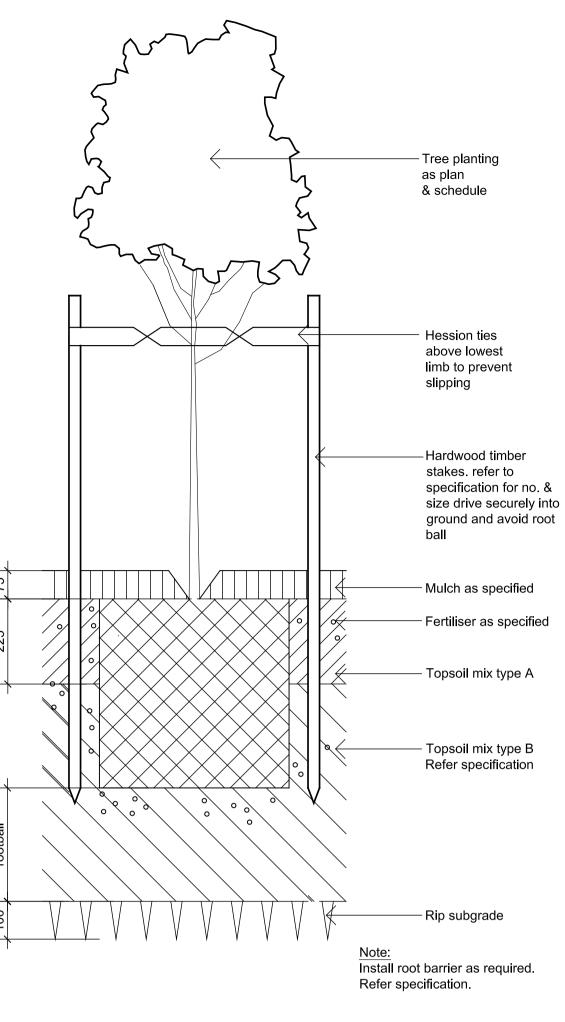




APPENDIX J SITE IMAGE – LANDSCAPE DETAILS & MAINTENANCE SCHEDULE







DETAIL - 75-200L TREE PLANTING ON GRADE

Symbol	Botanic Name	Common Name	Mature Size (h x w)	Pot Size	Spacing	Qty
	TREES					
Af	Angophora floribunda	Rough-Barked Apple	20 x 8	100L	As Shown	3
Av	Allocasuarina verticillata	Drooping She-Oak	8 x 7	100L	As Shown	1
Сс	Casuarina cunninghamiana	River Sheoak	20 x 6	100L	As Shown	10
El	Eucalyptus leucoxylon 'Eukie Dwarf'	Eukie Dwarf	7 x 5	100L	As Shown	5
En	Eucalyptus nicholii	Willow Peppermint	12 x 9	100L	As Shown	5
Md	Melaleuca decora	White Feather Honey Myrtle	6 x 3	100L	As Shown	3
	BAMBOO					
Do	Dendrocalamopsis oldhamii	Giant Timver Bamboo	15 x 2	300mm	As Shown	78

Maintenance Schedule

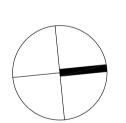
Table	ACTIVITY	FRE D	QUEN W	CY 2W	3W	М	3or6M	ACTION Daily, Weekly, Monthly
1	Logbook	+	VV	+	344	+	JUIDIVI	Complete a logbook entry every day at site and at least every two weeks. All actions listed below require a logbook entry. Upon request, make the logbook available for inspection. Submit copies of new entries in the logbook to the Contract Administrator on a monthly basis. Please note that
								more frequent, short, occasional inspection should result in less maintenance work when problems are observed earlier than they might otherwise have been seen. Maintenance requirements should extend for a minimum of two years
								after the completion of works or until such time as a minimum 80% survival rate for all plantings and a maximum five percent (5%) weed cover for the treated riparian corridor (controlled activity) is achieved.
								Maps or diagrams which identify the proposed riparian area, existing vegetation, vegetation to be retained, vegetation to be cleared, footprint of construction activities, areas of proposed revegetation etc should be prepared
2	Plant replacement			+		+		Inspect and replace failed plants within 2 weeks of observation of failure. Match species, size (original)
3	Mulch			+		+		and location of new with old. Inspect and replace mulch deficiencies within 2 weeks of observation. Prior to placing new mulch aerate the soil by fork turning to a depth of at least 100mm, roughly level the soil and then place mulch. Do not disturb major plant roots while aerating soil.
								It can be expected that mulch will have significantly broken-down after an estimated 12-month period following initial application. It is therefore recommended that all mulch beds are topped-up with a 50mm layer of woodchip/leaf mulch (Compliant with AS 4454) at this
								stage. This should be accompanied by a topdressing application of a 9-month, slow release, low phosphorous fertiliser to ensure that semi-established plantings do not suffer as a result of potential nitrogen draw-down that may be associated with the application of the 50mm mulch layer at the 12-month
4	Erosion control			+				period. Inspect every two weeks and repair ground, soil and mulch immediately. Maintain erosion control device as
5	Stakes and ties			+				necessary. Silt fencing installed for sediment control purposes to the east of the tributary. Silt fencing should be regularly inspected and repaired or reinstalled as necessary. Inspect every two weeks, adjust
6	Weed and rubbish			+				and/or replace as necessary but remove as plants mature and are able to support themselves. Inspect and remove immediately upor
	removal							observation. Leave no waste on site. Dispose of waste material at a designated waste disposal site. All herbaceous weeds should be managed to be at very-low percentage cover levels, (as a minimum), or better. Pasture grasses should be prevented from spreading into any bushland zones by applying a spot glyphosate herbicide spray application on the 1-metre wide buffer zone, on a monthly basis or as required. Maintenance weeding for a period of 24 months after the completion of primary works with an increase in maintenance hours occurring
7	Pruning			+				throughout the warmer growing months. Inspect every 2 weeks and prune as necessary to remove dead wood, improve plant shape and promote
8	Spraying			+				healthy vigorous new growth. Inspect every 2 weeks and action as necessary. Do not spray if other non-chemical methods will satisfy the need to remove insects. Spray for disease control only when absolutely
9	Urgent works		+					necessary. Complete within 1 week (7 days) of notification. Inspect and clear drains
10	Planting and fertilising			+			3m+	notification. Inspect and clear drains. Inspect every 2 weeks and remove spent flowers and dead stalks as they become apparent. Fertilise gardens every 3 months or other frequency in accordance with fertiliser manufacturer's directions.
11	Watering	+		+				Water when and where necessary every day at site and at least every 2 weeks generally. Do not allow soil and plants to dehydrate. Allow for prolonged rain, windy and dry periods. Water in the early morning or late afternoon to avoid excessive
	i .	1	1	1	1	1	1	evaporation during the heat of the

© 2016 Site Image (NSW) Pty Ltd ABN 44 801 262 380 as agent for Site Image NSW Partnership. All rights reserved. This drawing is copyright and shall not be reproduced or copied in any form or by any means (graphic, electronic or mechanical including photocopy) without the written permission of Site Image (NSW) Pty Ltd Any license, expressed or implied, to use this document for any purpose what so ever is restricted to the terms of the written agreement between Site Image (NSW) Pty Ltd and the instructing

The contractor shall check and verify all work on site (including work by others) before commencing the landscape installation. Any discrepancies are to be reported to the Project Manager or Landscape Architect prior to commencing work. Do not scale this drawing. Any required dimensions not shown shall be referred to the Landscape Architect for confirmation.

I LEC Amendments JD NM 22.09.2017 H Revised for Fire Services JW NM 13.07.2017 SM NM 31.01.2017 Updated boundaryplanting Updated boundaryplanting JD NM 10.11.2016 JD NM 18.10.2016 Revised Planting Construction certificate SM NM 04.10.2016 Construction certificate JD NM 23.03.2016 JW NM 17.03.2016 General Revisions JW NM 12.02.2016 A For Comment Issue Revision Description Drawn Check Date

LEGEND



Sell and Parker Pty Ltd

Proposed Alterations to **Existing Recycling Center** 23 & 45 Tattersal Rd, Kings Park

Level 1, 3-5 Baptist Street Redfern NSW 2016 Australia Tel: (61 2) 8332 5600

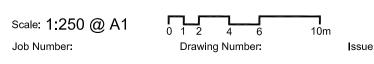
Fax: (61 2) 9698 2877 www.siteimage.com.au Site Image (NSW) Pty Ltd ABN 44 801 262 380

SITE IMAGE

CONSTRUCTION CERTIFICATE

Drawing Name:

Landscape Details



SS15-3178

501 l

APPENDIX K MONTHLY INSPECTION REPORT

Blacktown Monthly Landscape Inspection

Date

Northern boundary			
	ОК	Issue	Comment
Trees			
Shrubs			
Groundcovers			
Lawns			
Garden beds			
Weeds			
Eastern boundary			
	ОК	Issue	Comment
Trees			
Shrubs			
Groundcovers			
Lawns			
Garden beds			
Weeds			
Western boundary			
	ОК	Issue	Comment
Trees			
Shrubs			
Groundcovers			
Lawns			
Garden beds			
Weeds			

Southern boundary

	ОК	Issue	Comment
Trees			
Shrubs			
Groundcovers			
Lawns			
Garden beds			
Weeds			

All findings shall be reported to the Property and Development Manager for action.

APPENDIX L DPIE PLAN APPROVAL



Contact Name: Bruce Zhang Number: 02 9274 6137

Email: Bruce.Zhang@planning.nsw.gov.au

Mr Sean Fishwick Senior Environmental Consultant Arcadis Level 16, 580 George Street SYDNEY NSW 2000

Dear Mr Fishwick

Kings Park Metal Recycling Facility (SSD 5041) Approval of Environmental Management Plans

I refer to your email dated 23 August 2019, seeking approval for the following management plans:

- Waste Monitoring Management Plan (WMMP) (Condition B1, Part B, Schedule 2)
- Water Management Plan (WMP) (Condition B4, Part B, Schedule 2)
- Air Quality Management Plan (AQMP) (Condition B17, Part B, Schedule 2)
- Noise Management Plan (NMP) (Condition B29, Part B, Schedule 2)
- Emergency Response Plan (ERP) (Condition B36, Part B, Schedule 2)
- Landscape Management Plan (LMP) (Condition B39, Part B, Schedule 2)
- Operational Environmental Management Strategy (OEMS) (Condition C3, Part C, Schedule 2).

The Department has reviewed the revised management plans and concludes they are consistent with the relevant conditions. As such, the following plans are approved:

- Waste Monitoring Management Plan, prepared by Arcadis, dated 12 September 2019, Revision F
- Water Management Plan, prepared by Arcadis, dated 12 September 2019, Revision H
- Air Quality Management Plan, prepared by Arcadis, dated 11 September 2019, Revision E
- Noise Management Plan, prepared by Arcadis, dated 12 September 2019, Revision E
- Emergency Response Plan, prepared by Arcadis, dated 11 September 2019, Revision F
- Landscape Management Plan, prepared by Arcadis, dated 11 September 2019, Revision E
- Operational Environmental Management Plan, prepared by Arcadis, dated 12 September 2019, Revision E.

Should you have any queries in relation to this matter, please contact Bruce Zhang, Acting Senior Environmental Assessment Officer on the above contact details.

Yours sincerely

Chris Ritchie

Director

Industry Assessments

as delegate of the Planning Secretary

te 8/10/19.

